









Produced by the United States Geological Survey North American Datum of 1983 (NAD83) World Geodetic System of 1984 (WGS84). Projection and 1 000-meter grid:Universal Transverse Mercator, Zone 17T This map is not a legal document. Boundaries may be generalized for this map scale. Private lands within government reservations may not be shown. Obtain permission before entering private lands. Imager Roads. Names Hydrog Contor

Imagery			AIP, July	2015 - 00	tober	⁻ 2015
Roads		U.S.	Census	Bureau	Ι,	2016
Names				GNIS,	1979	- 2019
Hydrography	Nati	onal Hyd	rography [Dataset, 18	399 -	2019
Contours		Nationa	l Élevat	ion Data	set,	2010
BoundariesMultiple	e sources;	see n	netadata	file 2017	-	2018
WetlandsFWS	National	Wetlands	Invento	ry 2004	-	2007

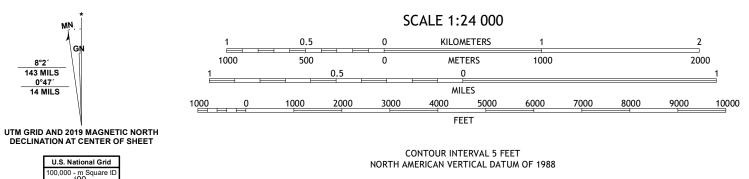
MN J

LF

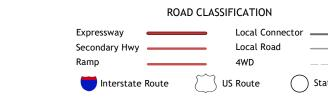
MF

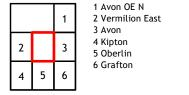
8°2´ 143 MILS

0°47′ 14 MILS



This map was produced to conform with the National Geospatial Program US Topo Product Standard, 2011. A metadata file associated with this product is draft version 0.6.18





OHIO

QUADRANGLE LOCATION

