

RIGHT OF WAY LEGEND SHEET WOO-6-0.00

> WOOD COUNTY WESTON TOWNSHIP T-5-N, R-9-E SECTIONS 21 & 28

## **INDEX OF SHEETS:**

LEGEND SHEET	1
PROPERTY MAP	2
SUMMARY OF ADDITIONAL R/W	3
R/W DETAIL SHEETS	48.5

## MONUMENT LEGEND

MONOMENT LEGEN
EXISTING R/W MONUMENT B
PROPOSED R/W MONUMENT
EXISTING CONCRETE MONUM
PROPOSED CONCRETE MONU
RAILROAD SPIKE FOUND
RAILROAD SPIKE SET
IRON PIN FOUND
IRON PIN FOUND W/ ID CAR
IRON PIN SET W/ ID CAP
IRON PIPE FOUND
IRON PIPE SET
P.K. NAIL FOUND
P.K. NAIL SET
MAG NAIL FOUND
MAG NAIL SET

I, David E. Seasly, P. S. have conducted a survey of the existing conditions for the Ohio Department of Transportation on 4 December 2014. The results of that survey are contained herein. The horizontal coordinates expressed herein are based on the Ohio State Plane Coordinates System North Zone on NAD83 (2011) datum. The Project Coordinates (US Survey Feet) are relative to State Plane Grid Coordinates (US Survey Feet) by a Project Adjustment Factor of 1.0000000. As a part of this project I have reestablished the locations of the existing property lines and the existing centerline of Right of Way for property takes contained herein. As a part of this project I have established the proposed property lines, calculated the Gross Take, present roadway occupied (PRO), Net Take and Net Residue; as well as prepared the legal descriptions necessary to acquire the parcels as shown herein. As a part of this work I have set right of way monuments at the property corners, property line intersection, points along the right of way and/or angle points on the right of way, Section Corners and other points as shown herein. All of my work contained herein was conducted in accordance with Ohio Administrative Code 4733-37 commonly known as "Minimum Standards for Boundary Surveys in the State of Ohio" unless noted. The words I and my as used herein are termean either pyself or someone working under my direct supervision.

David E. Seasly, Professional Land Surveyor 7050

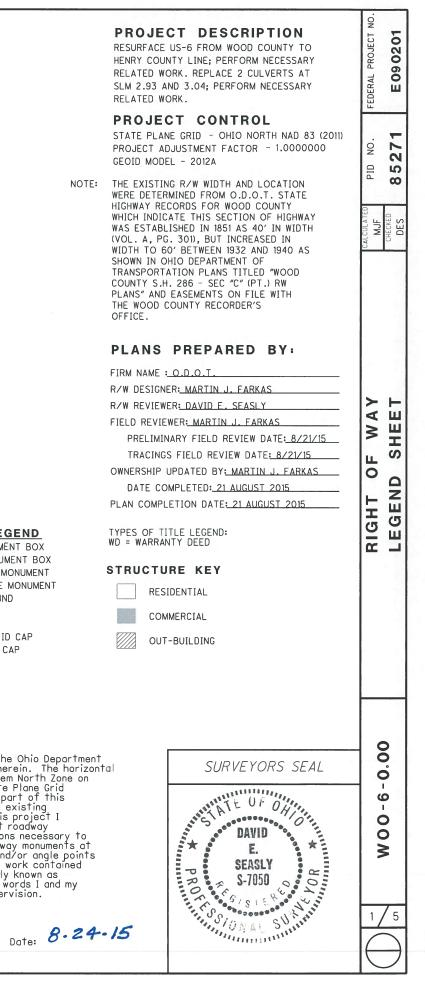
 $\bigcirc$ 

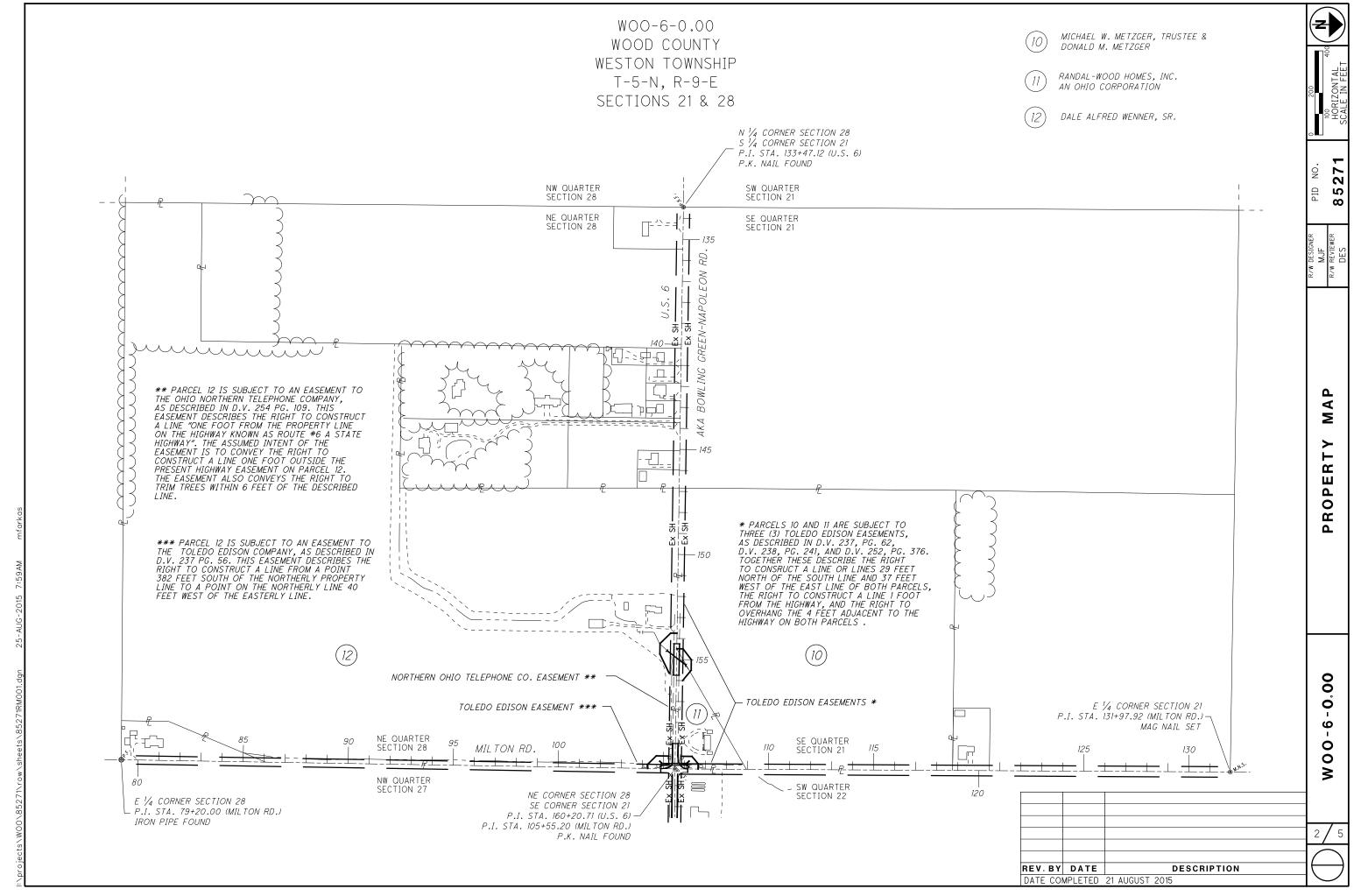
 $\bigcirc$ 

10.20V

 $\bigcirc$ 

 $\bigcirc$ 





 $\bigcirc$ 

 $\bigcirc$ 

 $\bigcirc$ 

 $\bigcirc$ 

	TOTAL NUMBER OF 1						NET TAKE = GROSS TAKE - PRO IN TAKE							
	OWNERSHIPS 0 TOTAL TAKES PARCELS 0 OWNERSHIPS W/ STRUCTURES INVOLVED					NET RESIDUE = RECORD AREA - TOTAL PRO - NET TAKE								
			ALL AREAS IN ACRES											
ARCEL NO.	OWNER	SHEET NO.	OWNERS RECORD	AUDITOR'S PARCEL	RECORD AREA	TOTAL P.R.O.	GROSS TAKE	P.R.O. IN TAKE	NET TAKE	STRUC- Ture	NET R	ESIDUE RIGHT	TYPE FUND	
10-WD	METZGER, MICHAEL W., TRUSTEE AND	2, 4	O.R. 3221, PG. 860	X77-509-210000010000	38.21	1.112	0.070	0.017	0.053		37.045		STATE	38.21 ACRES I
	METZGER, DONALD M.		D.V. 2362, PG. 632											
11-WD	RANDAL WOOD HOMES, INC. AN OHIO CORPORATION	2, 4, 5	O.R. 2039, PG. 475	X77-509-21000001000	2.23	0.550	0.515	0.422	0.093		1.587			2.23 ACRES P
12-WD	WENNER, DALE ALFRED SR.	2, 4, 5	O.R. 2250, PG. 402	X77-509-280000001000	103.5	1.813	0.709	0.491	0.218			101.469	STATE	

 $\bigcirc$ 

 $\bigcirc$ 

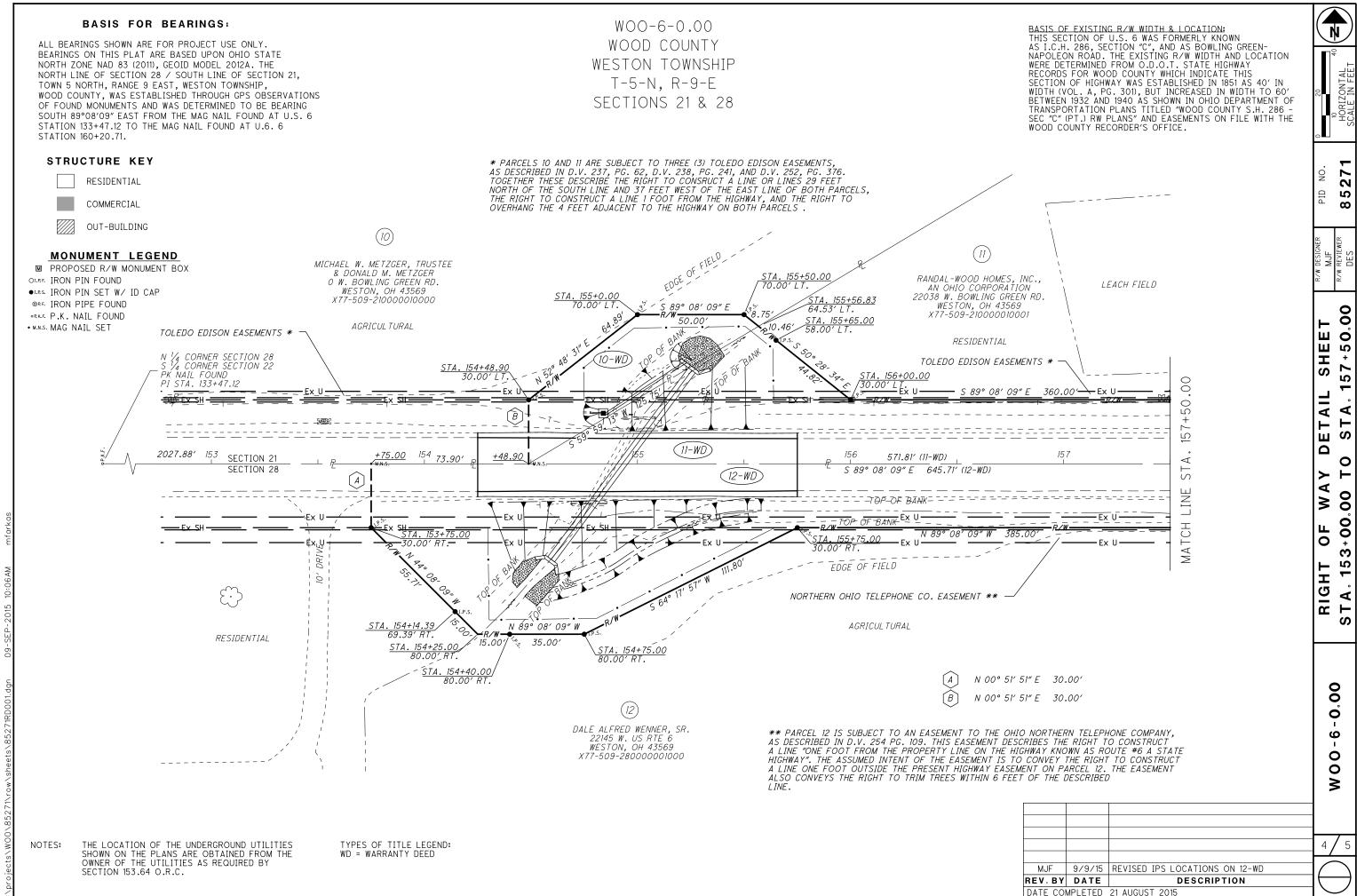
 $\bigcirc$ 

 $\bigcirc$ 

## GRANTEE

ALL RIGHT OF WAY ACQUIRED IN THE NAME OF THE STATE OF OHIO UNLESS OTHERWISE SHOWN. TYPES OF TITLE LEGEND: WD = WARRANTY DEED

* DENOTES RIGHT OF WAY ENCROACHMENT					
REMARKS	AS ACQUIRED BOOK PAGI				
PER AUDITOR, 38.200 ACRES PER DEED	OR 3426	80	FEDERAL PROJECT NO.		
PER AUDITOR, 2.232 ACRES PER DEED	OR 3420	885	PID NO.	85271	
	OR 3417	899		00	
			OB NO.	816	
			STATE JOB NO.	426816	
				r reviewer DES	
			R/W DESIGNER MJF	R/W REV DE	
				A≺	
				ΟΓ WAY	
			≻	ONAL RIGHT	
			SUMMARY	RIG	
			N N	AL	
			S		
				DIT	
				OF ADDITI	
			-	ОΓ	
				20	
				00°0-0-00 M	
				5 - -	
				C ≷	
			3	5	
REV.BY DATE DESC   FIELD REVIEW BY MARTIN J FARKAS OWNERSHIP VERIFIED BY MARTIN J FARK   OATE COMPLETED 21 AUGUST 2015	DATE: 8/ AS DATE: 8/		E	$\overline{)}$	



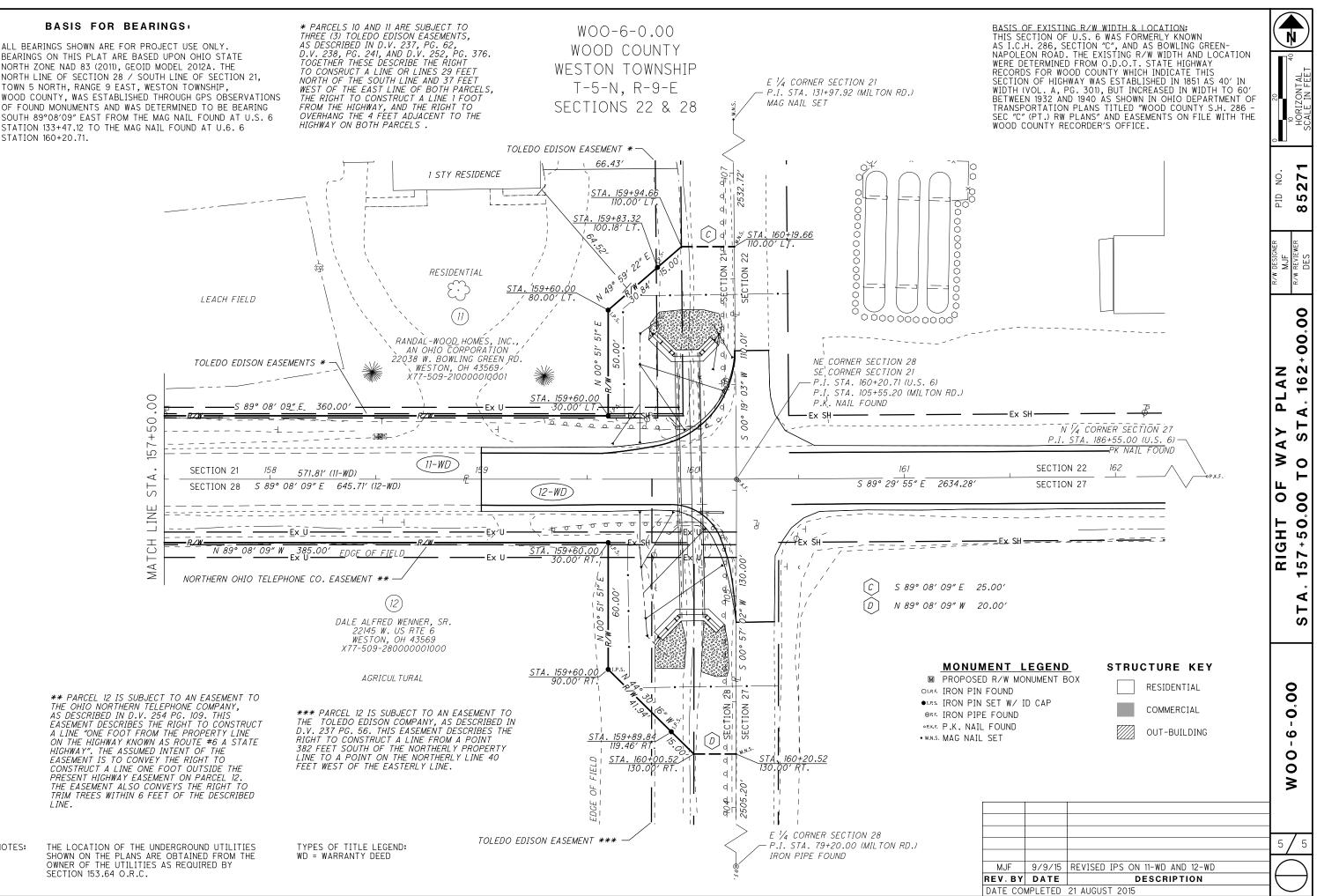
 $\bigcirc$ 

 $\bigcirc$ 

 $\bigcirc$ 

 $\bigcirc$ 

BEARINGS ON THIS PLAT ARE BASED UPON OHIO STATE NORTH ZONE NAD 83 (2011), GEOID MODEL 2012A. THE NORTH LINE OF SECTION 28 / SOUTH LINE OF SECTION 21, TOWN 5 NORTH, RANGE 9 EAST, WESTON TOWNSHIP, WOOD COUNTY. WAS ESTABLISHED THROUGH GPS OBSERVATIONS OF FOUND MONUMENTS AND WAS DETERMINED TO BE BEARING SOUTH 89°08'09" EAST FROM THE MAG NAIL FOUND AT U.S. 6 STATION 133+47.12 TO THE MAG NAIL FOUND AT U.6. 6 STATION 160+20.71.



 $\bigcirc$ 

 $\bigcirc$ 

 $\bigcirc$ 

 $\bigcirc$ 

NOTES: