					SHEE	T NUM	l						PART.		ITEM	ITEM	GRAND	UNIT	DESCRIPTION	SEE SHEE							
4 5	5	5 9 10 11		11 12		11	11	11	11	11	11	11 12	13	13 14	15	16	18	19	01/S<2/C V	02/NHS/C V	03/NFA/C V	11 = 101	EXT	TOTAL	ONT	Description	
																			ROADWAY								
				ļ								LUMP	LUMP	LUMP	201	11000	LS		CLEARING AND GRUBBING								
									LUMP			LUMP			202	11000	LS		STRUCTURE REMOVED								
_			61								33		61	33	SPECIAL	20270130	94	FT	PIPE CLEANOUT OVER 48"	10							
					102								102		SPECIAL	20270120	102	FT	PIPE CLEANOUT, 27" TO 48"	12,15,							
						52								52	202	35100	52	FT	PIPE REMOVED, 24" AND UNDER								
												_															
					1 1			-	2			2	1		202	20010	3	EACH	HEADWALL REMOVED								
									162			162			202	38000	162	FT	GUARDRAIL REMOVED								
									4			4			202	42010	4	EACH	ANCHOR ASSEMBLY REMOVED, TYPE E								
			0.0							44		44	0.0		203	20000	44	CY	EMBANKMENT								
			2.8						776			776	2.8		203	35110	2.8	CY	GRANULAR MATERIAL, TYPE B								
									375			375			606	15100	<i>375</i>	FT	GUARDRAIL, TYPE MGS WITH LONG POSTS								
									3			3			606	26150	3	EACH	ANCHOR ASSEMBLY, MGS TYPE E, NCHRP 350 OR MASH 2016								
\rightarrow									1			1		40	606	26550	1	EACH	ANCHOR ASSEMBLY, MGS TYPE T								
5												4		12	623	40520	16	EACH	RIGHT-OF-WAY MONUMENT								
												LUMP	LUMP	LUMP	503	11101	LS		COFFERDAMS AND EXCAVATION BRACING, AS PER PLAN	4							
																			EROSION CONTROL								
												2,000	2,000	2,000	832	30000	6,000	EACH	EROSION CONTROL								
			13.3			1		 					13.3		601	11000	13.3	SY	RIPRAP, TYPE D								
						1		3.5						3.5	601	32200	3.5	CY	ROCK CHANNEL PROTECTION, TYPE C WITH FILTER								
						1.8	5.6		75			75		7.4	601	32100	82.4	CY	ROCK CHANNEL PROTECTION, TYPE B WITH FILTER								
1												108	161	145	659	00300	414	CY	TOPSOIL								
30					1							973	1,452	1,305	659	10000	3,730	SY	SEEDING AND MULCHING								
					24								24		659	14000	24	SY	REPAIR SEEDING AND MULCHING								
1												0.13	0.2	0.18	659	20000	0.51	TON	COMMERCIAL FERTILIZER								
7												0.2	0.3	0.27	<i>659</i>	31000	0.77	ACRE	LIME								
1												5.3	7.8	/	659	35000	20.1	MGAL	WATER								
_																			POLYMOS								
_							1.50	1.50	7.			٦.	0.00	7 77	000	00000	75.00	014	DRAINAGE								
					0.92	0.33	1.52	1.52	31		0.7	31	0.92	3.37	602	20000	35.29	CY	CONCRETE MASONRY	10							
						1,					0.3			0.3	602	20001	0.3	CY	CONCRETE MASONRY, AS PER PLAN	19							
						11								11	611	04600	11	FT	12" CONDUIT, TYPE C								
_						28								28	611	07400	28	FT	18" CONDUIT, TYPE B								
_				<u> </u>		22								22	611	08200	22	FT	18" CONDUIT, TYPE F, 707.05 TYPE C OR 707.21								
_				5								5			SPECIAL	61196650	5	CY	GROUTING VOIDS AROUND CORRUGATED METAL PIPES	11							
					102								102		611	96550	102	FT	FIELD PAVING OF EXISTING PIPE, 42" ROUND CMP								
_						1 1								1	611	98510	1	EACH	CATCH BASIN, NO. 2-3								
									47			47			611	23600	47	FT	60" CONDUIT, TYPE A, 707.01 ALUMINIZED, 706.02, 707.33								
											LS			LS	611	99920	LS		DRAINAGE STRUCTURE, MISC.:, 2"x3/8" STEEL STRAPS	19							
			28										28		833	12000	28	FT	CONDUIT RENEWAL USING SPRAY APPLIED STRUCTURAL LINER, ARCH, 60"x54" THREE SIDED								
			30										30		843	50000	30	SF	PATCHING CONCRETE STRUCTURES WITH TROWELABLE MORTAR								
				46								46			899	10000	46	FT	CURED-IN-PLACE PIPE LINER 15" CMP								
							60	58						118	899	10000	118	FT	CURED-IN-PLACE PIPE LINER, 36" CMP								
																			2.112.22.22								
																			PAVEMENT								
		155										93.6		61.4	202	23000	155	SY	PAVEMENT REMOVED								
-		155										93.6		61.4	204	10000	155	SY	SUBGRADE COMPACTION								
		136										87		49	254	01000	136	SY	PAVEMENT PLANING, ASPHALT CONCRETE, 1.25" DEPTH								
_		34										21		13	301	46000	34	CY	ASPHALT CONCRETE BASE, PG64-22								
_		26										10		16	304	20000	26	CY	AGGREGATE BASE								
_		30										18		12	407	10000	30	GAL	TACK COAT								
_		18					_					11		/	441	50000	18	CY	ASPHALT CONCRETE SURFACE COURSE, TYPE 1, (448), PG64-22								
_																			TRAFFIO CONTROL								
_	40											00		00	014	11110	40	110110	TRAFFIC CONTROL								
	40					-						20		20	614	11110	40	HOUR	LAW ENFORCEMENT OFFICER WITH PATROL CAR FOR ASSISTANCE								
						_			'			,			621	00100	/	EACH	RPM								
									1			1			621	54000	1		RAISED PAVEMENT MARKER REMOVED								
+						1 0 00			4			4		0.00	626	00110	4		BARRIER REFLECTOR, TYPE 2 BIDIRECTIONAL								
_						0.02			0.02			0.02		0.02	642	00104	0.04		EDGE LINE, 6", TYPE 1								
_						0.01			0.01			0.01		0.01	642	00300	0.02	MILE	CENTER LINE, TYPE 1								
_																											
						1										40.5.5			STRUCTURE 20 FOOT SPAN AND UNDER (WAR-48-1682)								
			82			1		1					82		509	10000	82	LB	EPOXY COATED REINFORCING STEEL								
			39			1		1					39		510	10000	39	EACH	DOWEL HOLES WITH NONSHRINK, NONMETALLIC GROUT								
			29			1		1			1		29		516	13600	29	SF	1" PREFORMED EXPANSION JOINT FILLER								
						1								<u> </u>					INCIDENTALS								
						1						LUMP	LUMP	LUMP	624	10000	LS		MOBILIZATION								
\downarrow																		ı									
												LUMP LUMP	LUMP	LUMP LUMP	614 623	11000 10000	LS LS		MAINTAINING TRAFFIC CONSTRUCTION LAYOUT STAKES AND SURVEYING								

 \bigcirc

 \bigcirc

 \bigcirc

 \bigcirc

PROJECT EARTH DISTURBED AREA: 0.20 ACRES ESTIMATED CONTRACTOR EARTH DISTRUBED AREA: 0.0 ACRES NOTICE OF INTENT EARTH DISTURBED AREA: NO NOI REQUIRED MAINTENANCE)

EXISTING STRUCTURE 1856021 ARCH TYPE: SIZE: 60" x 54", 61' LONG SKEW: ALIGNMENT: TANGENT DATE BUILT: 1917 CONDITION: POOR LATITUDE: N 39° 27′ 49.16″ W 84° 12′ 11.46″ LONGITUDE:

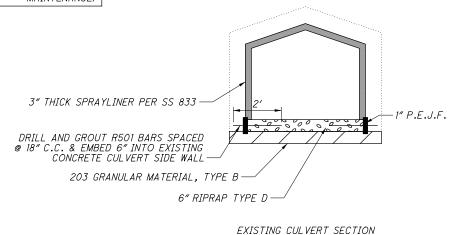
STREAM 1 & STREAM 2

STREAM 1 - 873.07

STREAM 2 - 873.50

STREAM:

OHWM:



-STREAM 1 EXIST. HEADWALL PATCH - - G-06-1 - - - - -- C-- --OH-T --- --28 FT 60"x54" \$PRAY LINE 3 SIDES S.R. 48 24 FT± REPLACE S.R. 48 CULVERT INVERT -WITH RIPRAP TYPE D PATCH 6' EXIST. HEADWALL PATCH - -OH-E- - -MMMMMMM STREAM 2

REHABILITATE CULVERT WAR-48-1682 BY PERFORMING THE FOLLOWING WORK:

- 1. REMOVE ALL LOOSE CONCRETE AND SANDBLAST EXPOSED REINFORCING REBAR PRIOR TO CONCRETE PLACEMENT.
- 2. PROVIDE RIPRAP TYPE D WITH WIRE MESH ALONG DETERIORATED CULVERT INVERT.
- 3. PROVIDE A STRUCTURAL SPRAYLINER WITH A MINIMUM THICKNESS OF 3" ON SIDES AND TOP IN THE MIDDLE SECTION OF CULVERT PER SUPPLEMENTAL SPECIFICATION 833 AND WITH WELDED WIRE FABRIC.
- 4. REPAIR ALL DETERIORATED WINGWALLS USING TROWELABLE MORTAR PER SUPPLEMENTAL SPECIFICATION 843.

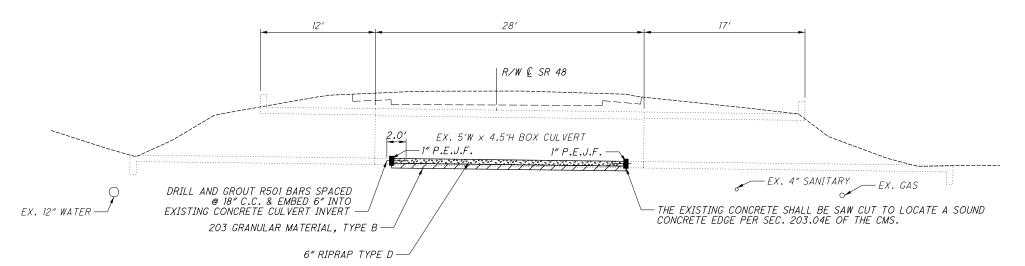
ITEM SPECIAL - PIPE CLEANOUT

THIS ITEM SHALL BE PAID FOR AT THE UNIT PRICE BID FOR ITEM SPECIAL - PIPE CLEANOUT. THIS PRICE SHALL INCLUDE THE COST FOR MATERIAL, EQUIPMENT, LABOR, AND ALL INCIDENTALS REQUIRED TO COMPLETE THE CLEANOUT.

THIS WORK SHALL CONSIST OF REMOVING SEDIMENT AND DEBRIS FROM THE EXISTING DRAINAGE CONDUITS SPECIFIED IN THE PLANS. ALL MATERIAL REMOVED SHALL BE DISPOSED OF AS PER 105.16 AND 105.17. ALL SEWERS SHALL BE CLEANED OUT TO THE SATISFACTION OF THE ENGINEER.

EXISTING STRUCTURE VERIFICATION

DETAILS AND DIMENSIONS SHOWN ON THESE PROPOSED PLANS PERTAINING TO THE EXISTING STRUCTURE HAVE BEEN OBTAINED FROM PLANS OF THE EXISTING STRUCTURE AND FROM FIELD OBSERVATIONS AND MEASUREMENTS. CONSEQUENTLY, SUCH DETAILS AND DIMENSIONS ARE INDICATIVE OF THE EXISTING STRUCTURE AND THE PROPOSED WORK, BUT THEY SHALL BE CONSIDERED TENTATIVE AND APPROXIMATE. THE CONTRACTOR IS REFERRED TO CMS SECTIONS 102.05, 105.02 AND 513.04. BASE THE CONTRACT BID PRICES UPON A RECOGNITION OF THE UNCERTAINTIES DESCRIBED ABOVE AND UPON A PREBID EXAMINATION OF THE EXISTING STRUCTURE. HOWEVER, THE DEPARTMENT WILL PAY FOR ALL PROJECT WORK BASED UPON ACTUAL DETAILS AND DIMENSIONS THAT HAVE BEEN VERIFIED IN THE FIELD.



ESTIMATED QUANTITIES (WAR-48-1682)								
ITEM	GRAND TOTAL	UNIT	T DESCRIPTION					
202	61	FT	SPECIAL - PIPE CLEANOUT, 48" AND OVER					
203	2.8	CY	GRANULAR MATERIAL, TYPE B					
503	LUMP	LS	COFFERDAMS AND EXCAVATION BRACING, AS PER PLAN					
509	82	LB	EPOXY COATED REINFORCING STEEL					
510	39	EA	DOWEL HOLES WITH NONSHRINK NONMETALLIC GROUT					
<i>516</i>	27	SF	1" PREFORMED EXPANSION JOINT FILLER					
611	13.3	SY	RIPRAP, TYPE D					
833	28	FΤ	CONDUIT RENEWAL USING SPRAY APPLIED LINER, 60" X 54" THREE SIDED CONCRETE STRUCTURE					
843	15 SF PATCHING CONC. STRUCTURES WITH TROWABLE MORTOR							

ESTIMATED CONTRACTOR EARTH DISTRUBED AREA: 0.0 ACRES NOTICE OF INTENT EARTH DISTURBED AREA: NO NOI REQUIRED

MAINTENANCE)

EXISTING STRUCTURE 1856048 TYPE: ROUND CMP SIZE: 15". 46' LONG SKEW: 00 ALIGNMENT: TANGENT DATE BUILT: 1939 CONDITION: CRITICAL LATITUDE: N 39° 26′ 21.48″ W 84° 18′ 5.68″ LONGITUDE: STREAM 4 STREAM: OHWM: (INVERT ELEVATION)

 \bigcirc

ITEM SPECIAL - GROUTING VOIDS AROUND CORRUGATED METAL PIPES

FILL VOIDS AROUND THE EXTERIOR OF THE EXISTING CORRUGATED METAL PIPE WITH GROUT.

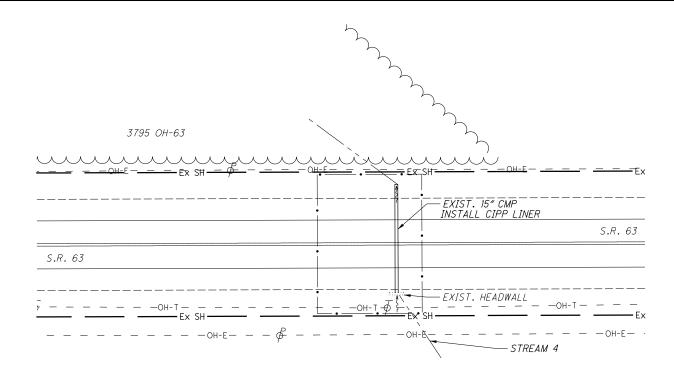
USE SOUNDING (TAPPING METAL WITH HAMMER) OR OTHER APPROVED METHOD TO DETERMINE THE PROPER LOCATION OF 6"x6" CUT-OUTS ON THE CIRCUMFERENCE. BEFORE BEGINNING CUTTING OPERATIONS, FINAL LOCATIONS OF THE CUT-OUTS SHALL BE APPROVED BY THE ENGINEER INSTALL GROUT PLUGS IN ALL CUT-OUTS. POUR OR PUMP LEAN GROUT PER ITEM 613 LOW STRENGTH MORTOR BACKFILL, TYPE 1 INTO THE CUT-OUT TO FILL ANY VOIDS. MONITOR THE EXISTING CONDUIT TO ENSURE THAT EXCESSIVE PRESSURE DOES NOT CAUSE DEFORMATION TO THE PIPE. IN AREAS OF SEVERE SECTION LOSS OF THE EXISTING INVERT, PROVIDE BRACING AS NECESSARY TO PREVENT DEFORMATION OF THE EXISTING PIPE. REPAIR ANY DAMAGES TO THE EXISTING PIPE AT NO ADDITIONAL COST.

REUSE AND WELD BACK THE CUT-OUTS AFTER GROUTING OPERATIONS HAVE BEEN COMPLETED. BUTT WELD ALL AROUND THE PERIMETER OF THE 6"x6" CUT-OUT.

PAYMENT FOR THE GROUT/LSM, REMOVAL OF 6"x6" SECTIONS OF EXISTING PIPE, BRACING, REATTACHING CUT-OUTS BY WELDING AND ALL OTHER LABOR, EQUIPMENT AND MATERIALS REQUIRED TO COMPLETE THE WORK SHALL BE INCLUDED IN UNIT PRICE BID FOR ITEM SPECIAL - GROUTING VOIDS AROUND CORREGATED METAL PIPES.

EXISTING STRUCTURE VERIFICATION

DETAILS AND DIMENSIONS SHOWN ON THESE PROPOSED PLANS PERTAINING TO THE EXISTING STRUCTURE HAVE BEEN OBTAINED FROM PLANS OF THE EXISTING STRUCTURE AND FROM FIELD OBSERVATIONS AND MEASUREMENTS. CONSEQUENTLY, SUCH DETAILS AND DIMENSIONS ARE INDICATIVE OF THE EXISTING STRUCTURE AND THE PROPOSED WORK. BUT THEY SHALL BE CONSIDERED TENTATIVE AND APPROXIMATE. THE CONTRACTOR IS REFERRED TO CMS SECTIONS 102.05, 105.02 AND 513.04. BASE THE CONTRACT BID PRICES UPON A RECOGNITION OF THE UNCERTAINTIES DESCRIBED ABOVE AND UPON A PREBID EXAMINATION OF THE EXISTING STRUCTURE. HOWEVER, THE DEPARTMENT WILL PAY FOR ALL PROJECT WORK BASED UPON ACTUAL DETAILS AND DIMENSIONS THAT HAVE BEEN VERIFIED IN THE FIELD.



REHABILITATE CULVERT WAR-63-0199 BY PERFORMING THE FOLLOWING WORK:

- 1. CLEAN CULVERT INTERIOR OF SEDIMENT AND DEBRIS.
- 2. FILL INVERT HOLES AT OUTLET AND INLET WITH MORTAR PRIOR TO LINING.
- 3. INSTALL CURED IN PLACE LINER (CIPP).

ESTIMATED QUANTITIES (WAR-63-0199)										
ITEM	GRAND TOTAL	UNIT	DESCRIPTION							
503	1	LS	COFFERDAMS AND EXCAVATION BRACING, AS PER PLAN							
611	5	CY	SPECIAL-GROUTING VOIDS AROUND CORRUGATED METAL PIPES							
899	46	FT	CURED IN PLACE PIPE LINER, 15" CMP							



CULVERT

AIL ш AND

Δ


>


T

≥ Ш CL

0		01	HORI7	A IV
TED	~	Ţ	3	~

EX SHALL	
	CULATED MLB HECKED TRB
SR 232 118	CAL





PROJECT EARTH DISTURBED AREA:

1834566

45° LF

TANGENT

SERIOUS

STREAM 8

1995

ROUND CMP

24", 52' LONG

N 38° 54′ 8.25″

W 84° 12′ 13.32″

(INVERT ELEVATION)

EXISTING STRUCTURE

CFN:

TYPE:

SIZE:

SKEW:

ALIGNMENT:

DATE BUILT:

CONDITION:

LONGITUDE: STREAM:

LATITUDE:

OHWM:

 \bigcirc

 \bigcirc

 \bigcirc

ESTIMATED CONTRACTOR EARTH DISTRUBED AREA: 0.0 ACRES

NOTICE OF INTENT EARTH DISTURBED AREA: NO NOI REQUIRED

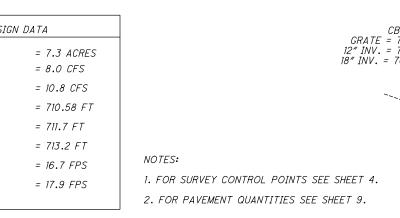
TYPE:

TYPE:

SIZE:

SKEW:

ABRASION LEVEL:



0.06 ACRES

REHABILITATE CULVERT CLE-232-0222 BY PERFORMING THE FOLLOWING WORK:

- 1. REMOVE EXISTING 24" CONDUIT.
- 2. INSTALL CB 2-3 AT INLET AND CONNECT 12" CONDUIT TO EXISTING CB AT PRIVATE DRIVEWAY.
- 3. INSTALL 18" BROKEN BACK CULVERT, HALF-HEIGHT HEADWALL AND RCP AT OUTLET.

DETAILS AND DIMENSIONS SHOWN ON THESE PROPOSED PLANS PERTAINING TO THE EXISTING STRUCTURE HAVE BEEN OBTAINED FROM PLANS OF THE EXISTING STRUCTURE AND FROM FIELD OBSERVATIONS AND MEASUREMENTS. CONSEQUENTLY, SUCH DETAILS AND DIMENSIONS ARE INDICATIVE OF THE EXISTING STRUCTURE AND THE PROPOSED WORK, BUT THEY SHALL BE CONSIDERED TENTATIVE AND APPROXIMATE. THE CONTRACTOR IS REFERRED TO CMS SECTIONS 102.05, 105.02 AND 513.04. BASE THE CONTRACT BID PRICES UPON A RECOGNITION OF THE UNCERTAINTIES DESCRIBED ABOVE AND UPON A PREBID EXAMINATION OF THE EXISTING STRUCTURE. HOWEVER, THE DEPARTMENT WILL PAY FOR ALL PROJECT WORK BASED UPON ACTUAL DETAILS AND DIMENSIONS THAT HAVE BEEN VERIFIED IN THE FIELD.

ESTIMATED QUANTITIES (CLE-232-0219)							
ITEM	GRAND TOTAL	UNIT	DESCRIPTION				
202	52	FT	PIPE REMOVED, 24" AND UNDER				
503	1	LS	COFFERDAMS AND EXCAVATION BRACING, AS PER PLAN				
601	1.8	CY	ROCK CHANNEL PROTECTION, TYPE B WITH FILTER				
602	0.33	CY	CONCRETE MASONRY				
611	11	FT	12" CONDUIT, TYPE C				
611	28	FT	18" CONDUIT, TYPE B				
611	22	FT	18" CONDUIT, TYPE F, 707.05 TYPE C OR 707.21				
611	1	EA	CATCH BASIN, NO. 2-3				
642	0.02	ΜI	EDGE LINE, 6", TYPE 1				
642	0.01	ΜI	CENTER LINE, TYPE 1				

EXISTING STRUCTURE VERIFICATION

	, 3' W X 8 , ROCK CH.	8' L X 2' D TYPE B HANNEL PROTECTION WITH FILTER
CB 2-3 GRATE = 713.0 12" INV. = 710.9	STREAM 8	FULL DEPTH PAVEMENT STA 117+06.8 TO 117+31.8
18" INV. = 709.4	€ R/W S.R. 232	PLANING AND RESURFACE STA 116+96.8 TO 117+06.8 AND STA 117+31.8 TO 117+41.8
S SEE SHEET 4. SEE SHEET 9.	2.0% MASONRY COLLAR O.0' WIN 2.0% MASONRY COLLAR O.0' WIN 28' 18" CONDUIT, TYPE B	
F	20 10 00110011, 1112 0	4' 18" TYPE F, 707.05 TYPE C OR 707.21

1684 OH-232

STA 117+05.4

28.31' R

STREAM 8

EX. CATCH BASIN TO REMAIN

CB NO. 2-3 STA 117+23.5

STA 117+16.97

11 FT 12" CONDUIT, TYPE C

SR 232

