ITEM 202 - REMOVAL ITEMS

THE COST OF REMOVING AND DISPOSING OF ITEMS PURSUANT TO ITEM 202.05 INCLUDING, BUT NOT LIMITED TO, SIDEWALK REMOVALS SHALL INCLUDE THE COST FOR SAW CUTTING.

ITEM 253 - PAVEMENT REPAIR, MISC.: STREET OPENING REPAIR TYPE A AND TYPE B

PAYMENT SHALL INCLUDE ALL MATERIALS AND WORK NECESSARY TO PERFORM PAVEMENT REPAIR TO THE LIMITS SHOWN IN THE PLANS PER THE CITY OF CLEVELAND STANDARD CONSTRUCTION

ITEM 202 - WALK REMOVED, AS PER PLAN

THE CONTRACTOR SHALL REMOVE ADA RAMPS TO AN 8-INCH DEPTH. IF THE PAVEMENT IS LESS THAN 8-IN THICK THE CONTRACTOR SHALL EXCAVATE TO A 8-IN DEPTH.

ALL OTHER SIDEWALKS SHALL BE REMOVED TO A 4-IN DEPTH. IF THE SIDEWALK IS LESS THAN 4-IN THICK THE CONTRACTOR SHALL EXCAVATE TO A 4-IN DEPTH.

EXCAVATED SOILS ARE THE CONTRACTOR'S RESPONSIBILITY TO REMOVE AND DISPOSE OF COMPLETELY OFF-SITE.

SIDEWALK SHALL BE REMOVED AT THE NEAREST JOINT. EDGES OF EXISTING CONCRETE SHALL BE SAWCUT SMOOTH.

THE COST FOR EXCAVATION, SOIL REMOVAL, AND SAW CUTTING SHALL BE INCIDENTAL TO THIS ITEM. ALL ITEMS TO RESTORE AREAS WHERE WALK IS REMOVED AND NOT REPLACED, SUCH AS BUT NOT LIMITED TO TOPSOIL, SEEDING, AND MULCHING, SHALL BE INCIDENTAL TO THIS ITEM. NO SEPARATE PAYMENT WILL BE

ITEM 608 - 4" CONCRETE WALK, AS PER PLAN

ALL CONCRETE SHALL BE A MINIMUM OF 4-IN AND HAVE A 2-IN COMPACTED SCREENING BED WHICH MEETS THE REQUIREMENTS 703.10 (LIMITED TO CRUSHED STONE). THE COST OF ALL LABOR, MATERIALS AND EQUIPMENT REQUIRED TO EXCAVATE, PLACE AND COMPACT SCREENING BED, LAYOUT AND FORM WORK, AND PLACEMENT OF NEW CONCRETE WALK SHALL BE INCLUDED IN THE CONTRACT UNIT PRICE BID FOR ITEM 608-4 IN CONCRETE WALK, AS PER PLAN. IN ADDITION AND WHERE APPLICABLE, THIS ITEM INCLUDES THE PRUNING OF OBSTRUCTING TREE ROOTS.

WHEN DECORATIVE WALK IS ENCOUNTERED, CONTRACTOR SHALL REMOVE THE BRICK AND SALVAGE FOR REUSE. ANY DECORATIVE WALK OUTSIDE THE CURB RAMP AREA IS TO BE REINSTALLED.

PER 608.03 (C), IT IS REQUIRED THAT 1/2-IN THICK EXPANSION JOINT MATERIAL (705.03) BE INSTALLED BETWEEN THE WALK AND THE BACK OF CURB OR ANY OTHER FIXED OBJECT, IN ADDITION TO THE LOCATION SPECIFIED UNDER 608.03(C). TRANSVERSE EXPANSION JOINTS SHALL BE CONSTRUCTED AT INTERVALS OF NOT MORE THAN 25 TO 30 FT UNLESS OTHERWISE DIRECTED BY THE ENGINEER. THE EXPANSION JOINT FILLER (705.03) SHALL BE PLACED AT THE TRANSVERSE EXPANSION JOINTS FOR THE FULL DEPTH / WIDTH OF THE CONCRETE WALK. THE TOP 1/2-IN OF THE EXPANSION JOINTS PLACED BETWEEN THE WALK AND THE BACK OF CURB SHALL BE SEALED WITH 705.04 JOINT SEALER.

UNLESS OTHERWISE REQUIRED BY MUNICIPAL STANDARDS / ORDINANCES, THE FINAL SURFACE SHALL BE TEXTURED BY USE OF AN ACCEPTED BROOM SO AS TO PRODUCE A UNIFORM. GRITTY, TRANSVERSE TEXTURE, AFTER WHICH, THE CONTRACTOR IS REQUIRED TO RETRACE THE PREVIOUS FORM JOINTS AND OUTSIDE EDGES OF THE WALK. (I.E. PICTURE FRAME).

LIMITS SHOWN ON THE PLANS MAYBE ADJUSTED IN THE FIELD AS APPROVED BY THE ENGINEER TO ENSURE THAT POSITIVE DRAINAGE CAN BE OBTAINED.

THE COST OF THE MATERIAL AND LABOR ASSOCIATED WITH THE ABOVE WORK IS INCLUDED IN THE CONTRACT UNIT PRICE BID FOR ITEM 608-4" CONCRETE WALK, AS PER PLAN.

CONSTRUCT IN PLACE CONCRETE ITEMS IN ACCORDANCE WITH THE ODOT CMS. EXCEPT AS MODIFIED BY GENERAL NOTE "CONCRETE MIX DESIGN (CLEVELAND 650)"AND OTHER GENERAL NOTES WITHIN THE PLAN SET. ALL COMPLETE IN PLACE ITEMS WILL INCLUDE THE REMOVAL OF THE ITEM PER SECTION 202.05 IN THE ODOT CMS.

CONCRETE MIX DESIGN (CLEVELAND 650)

CAST-IN-PLACE CONCRETE SHALL BE PROVIDED IN ACCORDANCE WITH THE ODOT CMS EXCEPT THE MINIMUM CONTENT OF THE MIX SHALL BE 650 LBS. PORTLAND CEMENT PER CUBIC YARD.

PAVEMENT WARPING - AS DIRECTED BY THE ENGINEER

CONTINGENCY QUANTITIES HAVE BEEN PROVIDED FOR PAVEMENT WARPING. AT THE DIRECTION OF THE ENGINEER, THE THE CONCTRACTOR SHALL USE THESE QUANTITIES TO ENSURE POSITIVE DRAINAGE AT THE INTERSECTIONS LISTED BELOW OR AT OTHER LOCATIONS AS DIRECTED BY THE ENGINEER:

MAYFIELD ROAD & MURRAY HILL ROAD LARCHMERE BOULEVARD & EAST 122ND STREET LARCHMERE BOULEVARD & EAST 126TH STREET LARCHMERE BOULEVARD & EAST 127TH STREET LARCHMERE BOULEVARD & EAST 128TH STREET LARCHMERE BOULEVARD & EAST 130TH STREET

THE FOLLOWING QUANTITIES HAVE BEEN CARRIED TO THE GENERAL SUMMARY FOR PAVEMENT WARPING:

ITEM 441 - ASPHALT CONCRETE SURFACE COURSE, TYPE 1, (448), ITEM 254 - PAVEMENT PLANING, ASPHALT CONCRETE 400 SY

ITEM 608 - CURB RAMP, AS PER PLAN

UNDER THIS PAY ITEM. THE CONTRACTOR SHALL BE RESPONSIBLE FOR LAYING OUT AND CONSTRUCTING AMERICANS WITH DISABILITIES ACT (ADA) COMPLIANT CURB RAMPS AND LANDINGS THAT CONFORM TO THE CITY OF CLEVELAND CURB RAMP STANDARD DRAWINGS. CITY OF CLEVELAND CURB RAMP STANDARD DRAWINGS, TYPE I THROUGH TYPE 11, SHALL BE USED AS A BASE FOR CONSTRUCTION OF THE CURB RAMPS. THE CURB RAMP TYPE IS SUBJECT TO ADJUSTMENT AND/OR CHANGE DUE TO FIELD CONDITIONS AND SHALL BE DETERMINED IN THE FIELD BASED ON BEST FIT TO FIELD CONDITIONS. THE CONTRACTOR SHALL BE RESPONSIBLE FOR VERIFYING TYPE OF CURB RAMP PROPOSED IN THE PLANS. UPON FINDING ANY DISCREPANCY, THE CONTRACTOR SHALL NOTIFY THE ENGINEER/INSPECTOR TO RESOLVE THE ISSUE. NO ADDITIONAL PAYMENT SHALL BE MADE IF THE CURB RAMP TYPE IS CHANGED OR FOR FIELD ADJUSTMENTS NECESSARY FOR THE COMPLETE INSTALLATION OF THE RAMP

ANY NEWLY CONSTRUCTED CURB RAMP NOT MEETING ADA REQUIREMENTS WILL BE REMOVED AND REPLACED BY THE CONTRACTOR, AT THEIR COST, TO THE SATISFACTION OF THE CITY.

DETECTABLE WARNING DEVICES SHALL CONFORM TO 712.14 AND SHALL CONSIST OF TRUNCATED DOME TILES TINTED BRICK RED. THE TRUNCATED DOMES SHALL HAVE A NOMINAL DIAMETER OF 0.9 INCHES AND A NOMINAL HEIGHT OF 0.2 INCHES. THE TILES SHALL BE 24 INCHES WIDE IN THE DIRECTION OF TRAVEL AND EXTEND THE FULL WIDTH OF THE CURB RAMP OR FLUSH SURFACE BUT NOT ON THE FLARE SURFACE. THE TILES SHALL BE LOCATED SO THAT THE EDGE NEAREST THE CURB LINE OR OTHER POTENTIAL HAZARD IS 6 TO 8 IN FROM THE CURB LINE OR OTHER POTENTIAL HAZARD.

PAYMENT SHALL BE MEASURED PER SQUARE FOOT FOR CURB RAMP AREAS AS INDICATED IN THE CITY OF CLEVELAND STANDARD DRAWINGS, TYPE 1 THROUGH TYPE 11. THE CURB RAMPS PAY LIMITS ARE INDICATED ON THE PLAN SHEETS. PAYMENT SHALL INCLUDE ALL LABOR, EQUIPMENT, AND MATERIALS NECESSARY TO CONSTRUCT THE NEW CURB RAMP, COMPLETE IN PLACE. PAYMENT INCLUDES SURVEYING. CONSTRUCTION LAYOUT. FORMWORK, REPLACEMENT OF 2-IN SCREENING BEDS, PLACEMENT OF SIDEWALK AND CURB CONCRETE FOR NEW RAMP, AND FURNISH AND PLACEMENT OF NEW DETECTABLE WARNINGS WITHIN THE PROPOSED RAMP AREAS. ALL SAW CUTTING, APPURTENANCES, AND OTHER WORK NECESSARY FOR THE COMPLETE INSTALLATION OF THE RAMP IS CONSIDERED INCIDENTAL TO THIS ITEM. ALL TOPSOIL, SEEDING, AND MULCHING REQUIRED ADJACENT TO THE CURB RAMP SHALL BE CONSIDERED INCIDENTAL TO THIS ITEM. SEEDING MIX SHALL CONFORM TO ODOT CMS 659.08 HIGH QUALITY SEEDS, CLASS 1.

CURB RAMPS ARE SHOWN ON THE PLANS FOR ESTIMATING PURPOSES. WORK BEYOND THE LIMITS OF THE CURB RAMP AREA SHALL BE PAID UNDER SEPARATE PAY ITEMS.

LIMITS SHOWN ON THE PLANS MAYBE ADJUSTED IN THE FIELD AS APPROVED BY THE ENGINEER TO ENSURE COMPLIANCE WITH ADA REQUIREMENTS AND TO ENSURE THAT POSITIVE DRAINAGE CAN BE

CONSTRUCT IN PLACE CONCRETE ITEMS IN ACCORDANCE WITH THE ODOT CMS, EXCEPT AS MODIFIED BY GENERAL NOTE "CONCRETE MIX DESIGN (CLEVELAND 650)"AND OTHER GENERAL NOTES WITHIN THE PLAN SET, ALL COMPLETE IN PLACE ITEMS WILL INCLUDE THE REMOVAL OF THE ITEM PER SECTION 202.05 IN THE ODOT CMS.

CONTINGENCY QUANTITIES

THE FOLLOWING QUANTITIES ARE FORWARDED TO THE GENERAL SUMMARY FOR USE AS DIRECTED BY THE ENGINEER:

10 CY ITEM 203 EXCAVATION 10 CY ITEM 203 EMBANKMENT 100 SY ITEM 659 SEEDING AND MULCHING, CLASS 1 1M GAL ITEM 659 WATER

EROSION CONTROL

ITEM 659 - SEEDING AND MULCHING, CLASS 1

SEEDING AND MULCHING SHALL BE IN CONFORMANCE WITH ODOT CMS 659.07, HIGH QUALITY SEEDS, CLASS I.

THE FOLLOWING ESTIMATED QUANTITIES HAVE BEEN CARRIED TO THE GENERAL SUMMARY. FOR USE AS DIRECTED BY THE ENGINEER, AND AS IN ADDITION TO THE PLAN ESTIMATED

ITEM 659 - SEEDING AND MULCHING, CLASS 1 - 2000 SY ITEM 659 - TOPSOIL (4" AVERAGE) - 222 CY ITEM 659 - COMMERCIAL FERTILIZER - 0.41 TON ITEM 659 - WATER - 11 MGAL

ITEM 832 - EROSION CONTROL, AS PER PLAN

ALL SOIL EROSION AND SEDIMENT CONTROL MEASURES ARE SPECIFIED HEREIN OR DIRECTED BY THE ENGINEER SHALL BE IN PLACE PRIOR TO ANY EXCAVATION.

CONTRACTOR SHALL PLACE INLET PROTECTION ON ALL EXISTING OR PROPOSED CATCH BASINS DOWNSTREAM FROM UNSTABILIZED AREAS. REFER TO THE OHIO RAINWATER AND LAND DEVELOPMENT MANUAL, CHAPTER 6 FOR DETAILS.

THE FOLLOWING ESTIMATED QUANTITY IS TO BE USED AS PLACED BY THE CONTRACTOR WITH THE ENGINEER'S CONCURRENCE FOR TEMPORARY EROSION AND SEDIMENT CONTROL MEASURES:

ITEM 832 - EROSION CONTROL, AS PER PLAN - 30,000 EACH

WATER SUPPLY

WATER WILL BE SUPPLIED TO THE CONTRACTOR AT THE NEAREST HYDRANT. THE COST OF THE WATER SUPPLY SHALL BE BORNE BY THE CONTRACTOR. THE CONTRACTOR SHALL OBTAIN THE NECESSARY PERMIT FROM THE CITY OF CLEVELAND WATER

THE CONTRACTOR WILL BE REQUIRED TO PROVIDE APPROVED STANDARD TIGHT HOSE AND FITTINGS WITH WHICH TO MAKE CONNECTIONS TO HYDRANTS AND OUTLETS. NO IMPROPER. WASTEFUL OR UNDUE USE OF WATER WILL BE PERMITTED.

DRAINAGE

<u>ITEM 611 - MANHOLE, NO. 3, AS PER PLAN</u> PAYMENT SHALL INCLUDE ALL WORK NECESSARY FOR

INSTALLATION OF THE CITY OF CLEVELAND, PRECAST MANHOLE COMPLETE IN PLACE AS SHOWN IN CITY OF CLEVELAND STANDARD CONSTRUCTION DRAWING MH-1. CONTRACTOR SHALL FIELD VERIFY EXISTING CONDUIT DIMENSIONS AT ALL LOCATIONS WITH PROPOSED CATCH BASINS. CITY OF CLEVELAND STANDARD CONSTRUCTION DRAWING A-605 SHALL BE USED FOR THE MANHOLF FRAME.

REVIEW OF DRAINAGE FACILITIES

BEFORE ANY WORK IS STARTED ON THE PROJECT AND AGAIN BEFORE FINAL ACCEPTANCE BY THE CITY REPRESENTATIVES OF THE CITY AND THE CONTRACTOR SHALL MAKE AN INSPECTION OF ALL EXISTING SEWERS WHICH ARE TO REMAIN IN SERVICE AND WHICH MAY BE AFFECTED BY THE WORK. THE CONDITION OF THE EXISTING CONDUITS AND THEIR APPURTENANCES SHALL BE DETERMINED FROM FIELD OBSERVATIONS. RECORDS OF THE INSPECTION SHALL BE KEPT IN WRITING BY THE CITY.

ALL NEW CONDUITS INLETS CATCH BASINS AND MANHOLES CONSTRUCTED AS A PART OF THE PROJECT SHALL BE FREE OF ALL FOREIGN MATTER AND IN A CLEAN CONDITION BEFORE THE PROJECT WILL BE ACCEPTED BY THE CITY.

ALL EXISTING SEWERS INSPECTED INITIALLY BY THE ABOVE MENTIONED PARTIES SHALL BE MAINTAINED AND LEFT IN A CONDITION REASONABLY COMPARABLE TO THAT DETERMINED BY THE ORIGINAL INSPECTION. ANY CHANGE IN THE CONDITION RESULTING FROM THE CONTRACTOR'S OPERATIONS SHALL BE CORRECTED BY THE CONTRACTOR TO THE SATISFACTION OF THE ENGINEER.

ADDITIONALLY, SOME EXISTING DRAINAGE INFORMATION SHOWN ON THESE PLANS IS FROM RECORD PLAN INFORMATION AND COULD NOT BE FIELD VERIFIED. PRIOR TO THE ORDERING OF ANY PRECAST MATERIALS. THE CONTRACTOR SHALL VERIFY AND RECORD THE DEPTHS OF THE EXISTING DRAINAGE STRUCTURES WHICH ARE BEING REMOVED AND REPLACED WITH NEW.

REVIEW OF DRAINAGE FACILITIES, CON'T

PAYMENT FOR ALL OPERATIONS DESCRIBED ABOVE SHALL BE INCLUDED IN THE CONTRACT PRICE FOR THE 611 ITEMS INCLUDED IN THE PLANS.

BICYCLE-SAFE CATCH BASIN GRATES

EXISTING CATCH BASINS SHALL BE MODIFIED BY REPLACING THE EXISTING GRATES WITH BICYCLE SAFE GRATES. SPECIFIC LOCATIONS HAVE NOT BEEN IDENTIFIED IN THE PLANS AND SHALL BE LEET TO THE DISCRETION OF THE ENGINEER, PAYMENT FOR THE ABOVE WORK SHALL BE INCLUDED IN ITEM SPECIAL, MISCELL ANEOUS METAL

ITEM SPECIAL - MISCELLANEOUS METAL, AS PER PLAN

EXISTING CASTINGS MAY PROVE TO BE UNSUITABLE FOR REUSE. AS DETERMINED BY THE ENGINEER. IT SHALL BE THE CONTRACTOR'S RESPONSIBILITY TO PROVIDE THE CASTINGS OF THE REQUIRED TYPE, SIZE AND STRENGTH (HEAVY DUTY OR LIGHT DUTY) FOR THE PARTICULAR STRUCTURE IN QUESTION. FOR AN CASTINGS THAT REQUIRE REPLACEMENT AND ANY WATER WORK ITEMS, THE CONTRACTOR SHALL USE CITY OF CLEVELAND STANDARDS. EXCEPT THAT ALL MATERIAL SHALL CONFORM TO ITEM 106.09 OF THE CONSTRUCTION AND MATERIALS SPECIFICATION MANUAL AND SHALL HAVE THE PRIOR APPROVAL OF THE ENGINEER.

THE CONTRACTOR IS CAUTIONED TO USE EXTREME CARE IN THE REMOVAL, STORAGE AND REPLACEMENT OF ALL EXISTING CASTINGS. CASTING DAMAGED BY THE NEGLIGENCE OF THE CONTRACTOR, AS DETERMINED BY THE ENGINEER, SHALL BE REPLACED WITH THE PROPER NEW CASTINGS AT THE EXPENSE OF THE CONTRACTOR

THE FOLLOWING ESTIMATED QUANTITY HAS BEEN CARRIED TO THE GENERAL SUMMARY FOR USE AS DIRECTED BY THE ENGINEER.

ITEM SPECIAL - MISCELLANEOUS METAL, AS PER PLAN 500 LB

COORDINATION WITH CLEVELAND WATER POLLUTION CONTROL

- 1. THE CONTRACTOR SHALL NOTIFY THE DIVISION OF WATER POLLUTION CONTROL (WPC) PRIOR TO THE START OF CONSTRUCTION AT 216-664-2756.
- 2. THE CONTRACTOR IS REQUIRED TO SUBMIT SEWER SHOP DRAWINGS TO WPC PRIOR TO THE SEWER INSTALLATION. THE DRAWINGS SHOULD INCLUDE THE SEWER PIPES, MANHOLES, CATCH BASINS AND OTHER SEWER APPURTENANCES.
- 3. WPC WILL INSPECT THE CITY SEWER INSTALLATION.
- 4. THE PROPOSED CITY SEWERS SHOULD BE CONSTRUCTED IN ACCORDANCE WITH THE PLANS AND SPECIFICATIONS APPROVED BY WPC. ANY DEVIATIONS FROM THE APPROVED PLANS OR SPECIFICATIONS REQUIRE A NEW SUBMITTAL REFLECTING THE CHANGES. UPON REVIEW OF THE REVISED ITEMS, WPC WILL REISSUE A NEW APPROVAL. IT'S A STRICTLY PROHIBITED TO CONSTRUCT ANY CITY SEWERS UNLESS THEY ARE APPROVED BY
- 5. UPON COMPLETION OF THE CITY SEWER INSTALLATION, THE CONTRACTOR IS REQUIRED TO SUBMIT AS-BUILT PLANS AND A VIDEOTAPED COPY OF THE NEW CITY SEWERS, WPC RESERVES THE RIGHT TO NOT APPROVE ANY CITY SEWER THAT DOES NOT MEET THE CITY REQUIREMENTS.
- 6. ALL EXISTING CITY CATCH BASIN CONNECTIONS SHOULD BE TELEVISED BY THE CONTRACTOR, AND INSPECTED AND APPROVED BY WPC INSPECTOR PRIOR TO THEIR REUSE.
- 7 THE DIVISION OF WATER POLITITION CONTROL (WPC) WILL COLLECT ALL CITY SEWER CASTINGS INCLUDING CATCH BASIN FRAMES AND GRATES, AND MANHOLE FRAMES AND COVERS, FOR ALL EXISTING CATCH BASINS THAT NEED TO BE ABANDONED OR REMOVED AND EXISTING MANHOLE COVERS THAT NEED TO BE REPLACED. THE CONTRACTOR SHALL DESIGNATE A LOCATION WHERE CASTINGS ARE TO BE STORED AND SHALL COORDINATE WITH WPC FOR THE COLLECTION OF ALL CASTINGS STORED IN THE DESIGNATED LOCATION.

ITEM 611 - CATCH BASIN NO. 3A, AS PER PLAN PAYMENT SHALL INCLUDE ALL WORK NECESSARY FOR

INSTALLATION OF THE CITY OF CLEVELAND, CATCH BASIN NO. 1 COMPLETE IN PLACE AS SHOWN IN CITY OF CLEVELAND STANDARD CONSTRUCTION DRAWING CB-1, CONTRACTOR SHALL FIELD VERIFY EXISTING CONDUIT DIMENSIONS AT ALL LOCATIONS WITH PROPOSED CATCH BASINS.

MDO

AR 09-08-20

ITEM 614, MAINTAINING TRAFFIC

LENGTH AND DURATION OF LANE CLOSURES AND RESTRICTIONS SHALL BE AT THE APPROVAL OF THE ENGINEER. IT IS THE INTENT TO MINIMIZE THE IMPACT TO THE TRAVELING PUBLIC. LANE CLOSURES OR RESTRICTIONS OVER SEGMENTS OF THE PROJECT IN WHICH NO WORK IS ANTICIPATED WITHIN A REASONABLE TIME FRAME AS DETERMINED BY THE ENGINEER SHALL NOT BE PERMITTED. THE LEVEL OF UTILIZATION OF MAINTENANCE OF TRAFFIC DEVICES SHALL BE COMMENSURATE WITH THE WORK IN PROGRESS.

NO CHANGES IN TRAFFIC PATTERNS SHALL TAKE PLACE DURING PEAK HOURS. 6:00 A.M TO 9:00 A.M AND 3:00 P.M TO 6:00 P.M MONDAY THROUGH FRIDAY. NO NIGHTTIME WORK IS ALLOWED.

ON TWO LANE ROADWAYS, TWO-WAY, ONE-LANE TRAFFIC SHALL BE MAINTAINED IN ACCORDANCE WITH ODOT STANDARD CONSTRUCTION DRAWING MT-97.10 AND CHAPTER 6F FLAGGER CONTROL OF THE OHIO MANUAL OF UNIFORM TRAFFIC CONTROL DEVICES CURRENT EDITION, LATEST REVISION.

FOR ALL OTHER ROADWAYS, A MINIMUM OF ONE-LANE IN EACH DIRECTION SHALL BE MAINTAINED AT ALL TIMES IN ACCORDANCE WITH ODOT STANDARD CONSTRUCTION DRAWINGS MT-95, MT-95 32 AND MT-95 61

PEDESTRIAN TRAFFIC SHALL BE MAINTAINED IN ACCORDANCE WITH ODOT STANDARD CONSTRUCTION DRAWING MT-110.10. IN ADDITION TO THE REQUIREMENTS OF MT-110.10. THE CONTRACTOR SHALL LIMIT THE TIME BETWEEN ITEM 202 WALK REMOVAL AND ITEM 608 CONCRETE WALK AND CURB RAMPS TO A MAXIMUM DURATION OF 14 CALENDAR DAYS.

NO FULL ROADWAY CLOSURES AND DETOURS ARE ANTICIPATED FOR ANY OF THE PROJECT LOCATIONS.

ALL WORK AND TRAFFIC CONTROL DEVICES SHALL BE IN ACCORDANCE WITH C&MS 614 AND OTHER APPLICABLE PORTIONS OF THE SPECIFICATIONS, AS WELL AS THE OHIO MANUAL OF UNIFORM TRAFFIC CONTROL DEVICES. PAYMENT FOR ALL LABOR, EQUIPMENT AND MATERIALS SHALL BE INCLUDED IN THE LUMP SUM CONTRACT PRICE FOR ITEM 614, MAINTAINING TRAFFIC, UNLESS SEPARATELY ITEMIZED IN THE PLAN.

LANES OPEN DURING HOLIDAYS OR SPECIAL EVENTS

NO WORK SHALL BE PERFORMED AND THE SAME NUMBER OF LANES AS WERE AVAILABLE AT THE START OF THE PROJECT SHALL BE OPEN TO TRAFFIC DURING THE FOLLOWING DESIGNATED HOLIDAYS OR EVENTS:

CHRISTMAS FOURTH OF JULY LABOR DAY NEW YEARS MEMORIAL DAY **THANKSGIVING**

THE PERIOD OF TIME THAT THE LANES ARE TO BE OPEN DEPENDS ON THE DAY OF THE WEEK ON WHICH THE HOLIDAY OR EVENT FALLS. THE FOLLOWING SCHEDULE SHALL BE USED TO THIS PERIOD:

DAY OF HOLIDAY OR EVENT	TIME ALL LANES MUST BE OPEN TO TRAFFIC
SUNDAY	12:00N FRIDAY THROUGH 6:00 AM MONDAY
MONDAY	12:00N FRIDAY THROUGH 6:00 AM TUESDAY
TUESDAY	12:00N MONDAY THROUGH 6:00 AM WEDNESDAY
WEDNESDAY	12:00N TUESDAY THROUGH 6:00 AM THURSDAY
THURSDAY	12:00N WEDNESDAY THROUGH 6:00 AM FRIDAY
THURSDAY (THANKSGIVING ONLY)	5:00AM WEDNESDAY THROUGH 6:00 AM MONDAY
FRIDAY	12:00N THURSDAY THROUGH 6:00 AM MONDAY
SATURDAY	12:00N FRIDAY THROUGH 6:00 AM MONDAY

SHOULD THE CONTRACTOR FAIL TO MEET ANY OF THESE REQUIREMENTS, THE COTRACTOR SHALL BE ASSESSED A DISINCENTIVE PER LANE VALUE CONTRACT (PN127).

NOTIFICATION OF TRAFFIC RESTRICTIONS

THROUGHOUT THE DURATION OF THE PROJECT. THE CONTRACTOR SHALL NOTIFY THE PROJECT ENGINEER IN WRITING OF ALL TRAFFIC RESTRICTIONS AND UPCOMING MAINTENANCE OF TRAFFIC CHANGES. THE CONTRACTOR SHALL ENSURE THE WRITING OF ALL TRAFFIC RESTRICTIONS AND UPCOMING MAINTENANCE OF TRAFFIC CHANGES. THE CONTRACTOR SHALL ENSURE THE WRITTEN NOTIFICATION IS SUBMITTED IN A TIMELY MANNER TO ALLOW THE PROJECT ENGINEER TO MEET THE REQUIRED TIME FRAMES SET FORTH IN THE TABLE BELOW TO INFORM THE SPECIAL HAULING PERMITS SECTION (HAULING.PERMITS@DOT.OHIO.GOV) AND THE DISTRICT PUBLIC INFORMATION OFFICE (PIO). THIS NOTIFICA-TION SHALL BE RECEIVED BY THE PROJECT ENGINEER PRIOR TO THE PHYSICAL SETUP OF ANY APPLICABLE SIGNS OR MESSAGE BOARDS.

INFORMATION SHOULD INCLUDE, BUT IS NOT LIMITED TO, ALL CONSTRUCTION ACTIVITIES THAT IMPACT OR INTERFERE WITH TRAFFIC AND SHALL LIST THE SPECIFIC LOCATION, TYPE OF WORK, ROAD STATUS, DATE AND TIME OF RESTRICTION, DURATION OF RESTRICTION, NUMBER OF LANES MAINTAINED, NUMBER OF LANES CLOSED, MINIMUM VERTICAL CLEARANCE, MINIMUM WIDTH OF DRIVABLE PAVE-MENT, DETOUR ROUTES, IF APPLICABLE, AND ANY OTHER INFORMATION REQUESTED BY THE PROJECT ENGINEER.

NOTIFICATION TIME TABLE									
ITEM	DURATION OF CLOSURE	NOTIFICATION DUE TO PERMITS AND PIO							
RAMP AND	>= 2 WEEKS	21 CALENDAR DAYS PRIOR TO CLOSURE							
ROAD CLOSURES	> 12 HOURS AND < 2 WEEKS	14 CALENDAR DAYS PRIOR TO CLOSURE							
	< 12 HOURS	4 BUSINESS DAYS PRIOR TO CLOSURE							
LANE CLOSURES/	>= 2 WEEKS	14 CALENDAR DAYS PRIOR TO CLOSURE							
RESTRICTIONS	< 2 WEEKS	5 BUSINESS DAYS PRIOR TO CLOSURE							
START OF CONSTRUCTION & TRAFFIC PATTERN CHANGES	N/A	14 CALENDAR DAYS PRIOR TO IMPLEMENTATION							

ANY UNFORESEEN CONDITIONS NOT SPECIFIED IN THE PLANS REQUIRING TRAFFIC RESTRICTIONS SHALL ALSO BE REPORTED TO THE PROJECT ENGINEER USING THE NOTIFICATION TIME TABLE.

ITEM 614, LAW ENFORCEMENT OFFICER (WITH PATROL CAR) FOR ASSISTANCE DURING CONSTRUCTION OPERATIONS

USE OF LAW ENFORCEMENT OFFICERS (LEOS) BY CONTRACTORS OTHER THAN THE USES SPECIFIED BELOW WILL NOT BE PERMITTED AT PROJECT COST. LEOS SHOULD NOT BE USED WHERE THE OMUTCD INTENDS THAT FLAGGERS BE USED.

IN ADDITION TO THE REQUIREMENTS OF C&MS 614 AND THE OMUTCD, A UNIFORMED LEO WITH AN OFFICIAL PATROL CAR (CAR WITH TOP-MOUNTED EMERGENCY FLASHING LIGHTS AND COMPLETE MARKINGS OF THE APPROPRIATE LAW ENFORCEMENT AGENCY) SHALL BE PROVIDED FOR THE FOLLOWING TRAFFIC CONTROL TASKS:

DURING THE ENTIRE ADVANCE PREPARATION AND CLOSURE SEQUENCE WHERE COMPLETE BLOCKAGE OF TRAFFIC IS REQUIRED.

DURING A TRAFFIC SIGNAL INSTALLATION WHEN IMPACTING THE NORMAL FUNCTION OF THE SIGNAL OR THE FLOW OF TRAFFIC, OR WHEN TRAFFIC NEEDS TO BE DIRECTED THROUGH AN ENERGIZED TRAFFIC SIGNAL CONTRARY TO THE SIGNAL DISPLAY (E.G., DIRECTING MOTORISTS THROUGH A RED LIGHT).

IN ADDITION TO THE REQUIREMENT OF C&MS 614 AND THE OMUTCD, A UNIFORMED LEO WITH AN OFFICIAL PATROL CAR (CAR WITH TOP-MOUNTED EMERGENCY FLASHING LIGHTS AND COMPLETE MARKINGS OF THE APPROPRIATE LAW ENFORCEMENT AGENCY) SHOULD BE PROVIDED FOR THE FOLLOWING TRAFFIC CONTROL TASKS AS APPROVED BY THE ENGINEER:

FOR LANE CLOSURES: DURING INITIAL SET-UP PERIODS, TEAR DOWN PERIODS. SUBSTANTIAL SHIFTS OF A CLOSURE POINT OR WHEN NEW LANE CLOSURE ARRANGEMENTS ARE INITIATED FOR LONG-TERM LANE CLOSURES/SHIFTS (FOR THE FIRST AND LAST DAY OF MAJOR CHANGES IN TRAFFIC CONTROL SETUP).

IN GENERAL, LEOS SHOULD BE POSITIONED IN ADVANCE OF AND ON THE SAME SIDE AS THE LANE RESTRICTION OR AT THE POINT OF ROAD CLOSURE, AND TO MANUALLY CONTROL TRAFFIC MOVEMENTS THROUGH SIGNALIZED INTERSECTIONS IN WORK ZONES.

LEOS SHOULD NOT FORGO THEIR TRAFFIC CONTROL RESPONSIBILITIES TO APPREHEND MOTORISTS FOR ROUTINE TRAFFIC VIOLATIONS. HOWEVER, IF A MOTORIST'S ACTIONS ARE CONSIDERED TO BE RECKLESS, THEN PURSUIT OF THE MOTORIST IS APPROPRIATE

THE LEOS WORK AT THE DIRECTION OF THE CONTRACTOR. THE CONTRACTOR IS RESPONSIBLE FOR SECURING THE SERVICES OF THE LEOS WITH THE APPROPRIATE AGENCIES AND COMMUNICATING THE INTENTIONS OF THE PLANS WITH RESPECT TO DUTIES OF THE LEOS. THE ENGINEER SHALL HAVE FINAL CONTROL OVER THE LEOS' DUTIES AND PLACEMENT. AND WILL RESOLVE ANY ISSUES THAT MAY ARISE BETWEEN THE TWO PARTIES.

ITEM 614, LAW ENFORCEMENT OFFICER (WITH PATROL CAR) FOR ASSISTANCE DURING CONSTRUCTION OPERATIONS (CONT'D)

ENSURE PROVIDED LEOS HAVE BEEN TRAINED APPROPRIATE TO THE JOB DECISIONS THEY ARE REQUIRED TO MAKE WHILE ON THE PROJECT, IN ACCORDANCE WITH C&MS 614.03.

THE LEO SHALL REPORT IN TO THE CONTRACTOR PRIOR TO THE START OF THE SHIFT, IN ORDER TO RECEIVE INSTRUCTIONS REGARDING SPECIFIC WORK ASSIGNMENTS DURING HIS/HER SHIFT. THE LEO IS EXPECTED TO STAY AT THE PROJECT SITE FOR THE ENTIRE DURATION OF HIS/HER SHIFT. THE LEO SHALL REPORT TO THE CONTRACTOR AT THE END OF HIS/HER SHIFT. SHOULD IT BE NECESSARY TO LEAVE THE PROJECT SITE. THE LEO SHALL NOTIFY THE ENGINEER. THE CONTRACTOR SHALL PROVIDE THE LEO WITH A TWO-WAY COMMUNICATION DEVICE WHICH SHALL BE RETURNED TO THE CONTRACTOR AT THE END OF HIS/HER SHIFT.

LEOS (WITH PATROL CAR) REQUIRED BY THE TRAFFIC MAINTENANCE TASKS ABOVE SHALL BE PAID FOR ON A UNIT PRICE (HOURLY) BASIS UNDER ITEM 614, LAW ENFORCEMENT OFFICER (WITH PATROL CAR) FOR ASSISTANCE. THE FOLLOWING ESTIMATED QUANTITIES HAVE BEEN CARRIED TO THE GENERAL SUMMARY.

ITEM 614, LAW ENFORCEMENT OFFICER WITH PATROL CAR FOR ASSISTANCE 620 HOURS

THE HOURS PAID SHALL INCLUDE ANY MINIMUM SHOW-UP TIME REQUIRED BY THE LAW ENFORCEMENT AGENCY INVOLVED.

ANY ADDITIONAL COSTS (ADMINISTRATIVE OR OTHERWISE) INCURRED BY THE CONTRACTOR TO OBTAIN THE SERVICES OF A LEO ARE INCLUDED WITH THE BID UNIT PRICE FOR ITEM 614, LAW ENFORCEMENT OFFICER WITH PATROL CAR FOR ASSISTANCE.

DUST CONTROL

THE CONTRACTOR SHALL FURNISH AND APPLY WATER FOR DUST CONTROL AS DIRECTED BY THE ENGINEER. THE FOLLOWING ESTIMATED QUANTITIES HAVE BEEN INCLUDED FOR DUST CONTROL PURPOSES:

ITEM 616, WATER 0.2 M. GAL.



BPT AR 09-08-20

> 113330 91

ESIGN AGENCY

moorphisessum

pridessum

prid

DESIGNER
MDO
REVIEWER
AR 09-08-20
PROJECT ID
113330

113330
HEET TOTAL
9 91

DESIGN AGENCY
B&N burgassmipte.com

265

20

131

15

10

AR 12/4/2020

113330

SHEET TOTAL 91

	40	Superior Avenue & Last of thi Street																	
6	42	Superior Avenue & East 91st Street	1					8		8						6	28.5		
7	44	Superior Avenue & East 99th Street	2					134		134				54			28.5		1
8	46	Superior Avenue & East Boulevard	1					65		65						2	4.5		
9	47	Saint Clair Avenue & East 103rd Street	2																i .
10	48	West 112th Street & Clifton Boulevard	2									1		16	2	4	53		i .
11	51	West 116th Street and Clifton Boulevard	2									1			2	4	53		1
12	54	Detroit Avenue & West 95th Street																	I
13	55	Detroit Avenue & West 80th Street	1																ĺ .
14	56	Detroit Avenue & West 67th Street	2																I
15	58	Detroit Avenue & West 49th Street																	ĺ .
16	59	Madison Avenue & West 74th Street - Midblock												30			18		1
17	60	West 61st Street & Lorain Avenue																	1
20	61	West 3rd Street & Frankfort Avenue	2															4	1
21	62	West 9th Street & Johnson Court	2																ī
22	63	West 9th Street & West Lakeside Avenue	2	2	1 3	30	40	17	1	17			1					3	1
23	64	Lee Road (Midblock) South of Telfair Avenue	2															2	2
24	65	East Boulevard & Juniper Road	2													2	22		i
25	66	East Boulevard & Ford Drive	2											15			13	1	1
26	67	East Boulevard & Wade Oval Drive	2											16		2	44	1	1
27	69	Mayfield Road & East 124th Place	2															1	1
28	71	Mayfield Road & Murray Hill Road	2																ĺ
29	73	Mayfield Road & Coltman Road	2																ĺ
30	75	Mayfield Road & Random Road	1																ĺ
31	76	Larchmere Boulevard & East 130th Street																	ĺ
32	77	Larchmere Boulevard & East 128th Street																	ĺ
35	80	Larchmere Boulevard & East 122nd Street																	ĺ
36	81	Larchmere Boulevard & East 121st Street																ļ	Ī
38	82	Magnet Avenue & East 55th Street	2															1	1
39	83	Broadway Avenue & Barkwill Avenue	2	2	1 3	15	30	5		5			1	1				1	1
41	84	Broadway Avenue & Portage Avenue	2																
42	85	Broadway Avenue & Blanche Avenue	2															1	1
43	86	Broadway Avenue & Hillman Avenue	2																
44	87	Lorain Avenue & West 162nd Street	1					56		56	2								
45	88	Benham Avenue & East 93rd Street	2																
49	89	East 13th Street & Rockwell Avenue	2																
50	90	Broadway Avenue & McBride Avenue	1					66		66	2								
51	91	Chester Avenue & East 13th Street	1					28		28									
. L																			
. L																			
001.dgn																			
000																			
\$\tag{2}																			
3330																			
311%																			
st st																			

625

EACH

4

58

Intersection Priority Number

SHEET CODE

38

39

40

TOTALS CARRIED TO GENERAL SUMMARY

Intersection

Chester Avenue & East 70th Street

Chester Avenue & East 71st Street

Superior Avenue & East 87th Street

625

EACH

625

EACH

625

EACH

625

9

FT

625

NO. 4 AWG 600 VOLT DISTRIBL CABLE

FT

45

70

736

625

CONDUIT, 2", 725.05

FT

186

171

625

CONDUIT, 3", 725.05

FT

625

CONDUIT, 2", 725.05CONCRETE ENCASED

FT

625

EACH

625

FT

163

159

701

625

PULL BOX, 725.06, SIZE 4

EACH

4

12

625

EACH

625

EACH

625

POLE REMOVED FOR REFERECTION

EACH

625

EACH

630

GROUND MOUNTED SUPPORT, POST

FT

630

EACH

630

EACH

630

SIGN, FLAT SHEET

SF

630

REMOVAL OF GROUND MOUNTED SIGN AND DISPOSAL

EACH

REMOVAL OF GROUND MOUNTED POST SUPPORT AND DISPOSAL

EACH

TRAFFIC SUBSUMMARY

BPT

AR 12/4/2020

POWER SUPPLY FOR TRAFFIC SIGNALS

ELECTRIC POWER SHALL BE OBTAINED FROM THE POWER POLE IN THE NORTH EAST CORNER OF CLIFTON AND W. 110 TH ST FOR THE PEDESTRIAN HYBRID BEACON AT THE INTERSECTION OF CLIFTON AND W. 112TH ST. POWER SUPPLIED SHALL BE 120 VAC

ELECTRIC POWER SHALL BE OBTAINED FROM THE POWER POLE IN THE SOUTH EAST CORNER OF CLIFTON AND W. 117 TH ST FOR THE PEDESTRIAN HYBRID BEACON AT THE INTERSECTION OF CLIFTON AND W. 116TH ST. POWER SUPPLIED SHALL BE 120 VAC

SIGNAL ACTIVATION

PRIOR TO ACTIVATING THE NEW TRAFFIC SIGNAL TO STOP-AND-GO MODE AND/OR REMOVING THE EXISTING TRAFFIC SIGNAL FROM SERVICE. ALL ITEMS IN THE PROPOSED SIGNAL PLAN SHALL BE FULLY COMPLETED, (I.E., VEHICLE DETECTION, PEDESTRIAN SIGNAL HEADS, ETC). IF THERE ARE CONSTRUCTABILITY ISSUES (I.E., ROADWAY WIDENING, ETC.) THAT PREVENT THE SIGNAL FROM BEING COMPLETED PRIOR TO ACTIVATION, IT SHALL BE BROUGHT TO THE ATTENTION OF THE PROJECT ENGINEER AND DISTRICT TRAFFIC ENGINEER. THE DISTRICT TRAFFIC ENGINEER WILL THEN REVIEW, APPROVE OR REJECT PROPOSALS TO ACTIVATE THE TRAFFIC SIGNAL PRIOR TO COMPLETION.

THE CONTRACTOR SHALL NOTIFY THE PROJECT ENGINEER AND DISTRICT TRAFFIC ENGINEER AT LEAST 10 WORKING DAYS PRIOR TO SCHEDULING THE FINAL INSPECTION OF THE SIGNAL INSTALLATION. FINAL INSPECTION IS NOT CONSIDERED COMPLETE UNTIL DESIGNATED DISTRICT TRAFFIC PERSONNEL INSPECT THE TRAFFIC SIGNAL AND ISSUE WRITTEN APPROVAL IF ISSUES ARE FOUND DURING THE FINAL INSPECTION THAT EFFECT THE SAFETY OF THE TRAVELING PUBLIC AND/OR THE EFFICIENCY OF THE INTERSECTION. THE SIGNAL SHALL NOT BE ACTIVATED ON THE PROPOSED DATE. ANY PUNCH LIST ITEMS THAT ARE FOUND SHALL BE CORRECTED AND REINSPECTED BY DISTRICT TRAFFIC PERSONNEL PRIOR TO FINAL ACCEPTANCE. ODOT FORCES SHALL ONLY ASSUME DAY TO DAY MAINTENANCE OF THE TRAFFIC SIGNAL AFTER FINAL WRITTEN ACCEPTANCE HAS BEEN ISSUED

632 CONTROLLER, MISC.: CONTROLLER, TYPE SIEMENS M-60

THIS ITEM SHALL BE PER CMS 633 AND 732. PAYMENT FOR ITEM 633 CONTROLLER, MISC: CONTROLLER, TYPE SIMENS M-60 SHALL BE MADE AT THE CONTRACT UNIT PRICE PER EACH AND SHALL INCLUDE ALL LABOR, MATERIALS, AND EQUIPMENT TO INSTALL

STRAIN POLE AND PEDESTAL FOUNDATION ELEVATIONS

ELEVATIONS SHOWN IN THE PLANS FOR STRAIN POLE AND PEDESTAL FOUNDATIONS ARE FOR COMPUTATIONAL PURPOSES ONLY. THE ACTUAL ELEVATION OF THE FOUNDATION SHALL BE IN ACCORDANCE WITH TRAFFIC SCD TC-21.21 PROVIDED THE EXISTING SLOPE IS LESS THAN 6:1.

AT LOCATIONS WHERE THE EXISTING SLOPE IS 6:1 OR GREATER THE BURIED DEPTH OF FOUNDATION, AS SHOWN IN SCD TC-21.21 SHALL APPLY TO THE LOW SIDE OF THE SLOPE. THE TOP OF THE FOUNDATION SHALL BE SET 2 INCHES ABOVE THE EXISTING SURFACE ON THE HIGH SIDE OF THE SLOPE. THE ADDITIONAL DEPTH OF FOUNDATION NECESSARY TO MEET THESE REQUIREMENTS SHALL BE ADDED TO THE FORMED TOP.

632 PEDESTRIAN SIGNAL HEAD (LED), (COUNTDOWN), TYPE D2,

IN ADDITION TO THE REQUIREMENTS OF C&MS 632 AND 732 THE FOLLOWING SHALL APPLY:

- 1. SIGNAL HEADS AND VISORS SHALL BE CONSTRUCTED OF BLACK POLYCARBONATE PLASTIC AND MEET ITE SPECIFICATIONS.
- 2. PROPER EXTERIOR COLORS SHALL BE OBTAINED BY USE OF COLORED PLASTIC MATERIAL RATHER THAN PAINTING.
- 3. PIPE, SPACERS AND FITTINGS CONSTRUCTED OF POLYCARBONATE PLASTIC MAY BE USED IN LIEU OF GALVANIZED STEEL OR ALUMINUM.
- 4. THE PEDESTRIAN SIGNAL HEAD SHALL BE OF THE LED COUNTDOWN TYPE.
- 5. NEW ATTACHMENT HARDWARE AND FITTINGS SHALL BE USED.
- 6. THE LIGHT EMITTING DIODE (LED) MODULES SHALL MEET THE REQUIREMENTS OF C&MS 732.04-C. THE CONTRACTOR SHALL PROVIDE ODOT, IN WRITING, WITH THE LED MANUFACTURER NAME, SERIAL NUMBER, PART NUMBER, DESCRIPTION OF LAMP, AND DATE OF MANUFACTURE FOR ALL LED UNITS THAT ARE TO BE USED IN THE SIGNAL HEAD PRIOR TO INSTALLATION, FOR ACCEPTANCE AND WARRANTY PURPOSES.

PAYMENT FOR ITEM 632 PEDESTRIAN SIGNAL HEAD (LED), (COUNTDOWN), TYPE D2, AS PER PLAN SHALL BE MADE FOR THE NUMBER OF COMPLETE SIGNAL HEAD FURNISHED AND INSTALLED, INCLUDING ALL LABOR, EQUIPMENT, MATERIALS AND NEW ATTACHMENT HARDWARE.

633 CABINET, TYPE TS-2

THE CABINET SHALL BE FURNISHED AND INSTALLED ACCORDING TO CMS 633 AND 733 AND BE LISTED ON THE TRAFFIC AUTHORIZED PRODUCTS LIST (TAP).

THE POLE-MOUNTED CABINET SHALL BE A NEMA TS-2, TYPE 1, CABINET SIZE 7 WITH 16 LOAD SWITCH BAYS, LED UNDER-SHELF LIGHTING, POWER HARNESSES FOR BOTH TS2 TYPE 1 AND TYPE 2 CONTROLLERS AND SHALL HAVE A MINIMUM OF THREE SHELVES.

EACH CABINET SHALL COME EQUIPPED WITH TWO 16-CHANNEL CABINET DETECTOR RACKS (CDR) INCLUDING BUS INTERFACE UNITS (BIU). THE LOOP DETECTOR TERMINATION PANEL FOR THE SECOND DETECTOR RACK SHALL BE OMITTED.

THE CABINET SHALL BE FURNISHED WITH AN EDI MMU AS ALLOWED ON THE TAP/APPROVED PRODUCTS LIST.

PAYMENT FOR ITEM 633 CABINET, TYPE TS-2, AS PER PLAN WILL BE AT THE CONTRACT BID PRICE PER EACH COMPLETE AND IN PLACE INCLUDING ALL CONNECTIONS TESTED AND ACCEPTED.

632 SIGNAL SUPPORT FOUNDATION, AS PER PLAN

PRIOR TO ORDERING THE SIGNAL SUPPORTS, THE CONTRACTOR SHALL CONTACT OUPS TO HAVE ALL THE UTILITIES LOCATED IN THE FIELD THEN MEET WITH THE PROJECT ENGINEER TO LOCATE THE PROPOSED SUPPORT LOCATIONS TO INSURE THERE ARE NO CONFLICTS WITH UTILITIES. IF THERE ARE ISSUES, THE PROJECT ENGINEER SHALL PROVIDE GUIDANCE AS TO THE RELOCATION OF THE SUPPORT POLES.

PAYMENT WILL BE AT THE CONTRACT UNIT PRICE AND WILL BE FULL COMPENSATION FOR ALL LABOR, MATERIALS, TOOLS, EQUIPMENT AND OTHER INCIDENTALS NECESSARY FOR EACH SUPPORT FURNISHED, IN PLACE, COMPLETE AND ACCEPTED.

632 SIGNALIZATION, MISC.: UNLASH AND RELASH MESSENGER WIRE

THE CONTRACTOR SHALL REMOVE EXISTING MESSENGER WIRE LASHING RODS AND REINSTALL THEM AS NECESSARY FOR THE INSTALLATION OF ANY NEW CABLES ON THE EXISTING INTER-SECTION SIGNAL SPANS. THE CABLES SHALL ENTER THE EXISTING STRAIN POLE THROUGH THE POLE CABLE ENTRANCE FITTING AND USE THE EXISTING CONDUIT SYSTEM TO GET TO THE CONTROLLER CABINET. THE NEW CABLES SHALL BE SUPPORTED BY A NEW CABLE SUPPORT ASSEMBLY AT THE TOP OF THE STRAIN POLE.

THE NEW SIGNAL CABLES SHALL BE BID BY SEPARATE BID ITEMS.

PAYMENT FOR ITEM 632 "SIGNALIZATION MISC.: UNLASH AND RELASH MESSENGER WIRE" SHALL BE MADE AT THE CONTRACT UNIT PRICE PER FOOT AND SHALL INCLUDE ALL LABOR MATERIALS, CABLE SUPPORT ASSEMBLIES AND EQUIPMENT TO INSTALL NEW CABLES ON EXISTING SIGNAL SPAN WIRE INSTALLATIONS.

632 SIGNALIZATION, MISC.: PEDESTRIAN SIGNAL HEAD (LED), (COUNTDOWN), TYPE D2, RETROFITTED

IN ADDITION TO THE REQUIREMENTS OF C&MS 632 AND 732 THE FOLLOWING SHALL APPLY:

- 1. SIGNAL HEADS AND VISORS SHALL BE CONSTRUCTED OF BLACK POLYCARBONATE PLASTIC AND MEET ITE
- 2. PROPER EXTERIOR COLORS SHALL BE OBTAINED BY USE OF COLORED PLASTIC MATERIAL RATHER THAN PAINTING.
- 3. PIPE, SPACERS AND FITTINGS CONSTRUCTED OF POLYCARBONATE PLASTIC MAY BE USED IN LIEU OF GALVANIZED STEEL OR ALUMINUM.
- 4. THE PEDESTRIAN SIGNAL HEAD SHALL BE OF THE LED COUNTDOWN TYPE.
- 5. NEW ATTACHMENT HARDWARE AND FITTINGS SHALL BE USED.
- 6. THE LIGHT EMITTING DIODE (LED) MODULES SHALL MEET THE REQUIREMENTS OF C&MS 732.04-C. THE CONTRACTOR SHALL PROVIDE ODOT, IN WRITING, WITH THE LED MANUFACTURER NAME, SERIAL NUMBER, PART NUMBER, DESCRIPTION OF LAMP. AND DATE OF MANUFACTURE FOR ALL LED UNITS THAT ARE TO BE USED IN THE SIGNAL HEAD PRIOR TO INSTALLATION, FOR ACCEPTANCE AND WARRANTY PURPOSES

632 SIGNALIZATION, MISC.: PEDESTRIAN SIGNAL HEAD (LED), (COUNTDOWN), TYPE D2, RETROFITTED (CONT'D)

IN ADDITION TO THE NEW PEDESTRIAN SIGNAL HEAD SHALL BE MOUNTED IN THE SAME LOCATION AS THE EXISTING PEDESTRIAN SIGNAL HEAD THAT WAS REMOVED. THIS ITEM SHALL ALSO INCLUDE THE CONDUIT RISER AND MOUNTING HARDWARE. THE NEW SIGNAL HEAD SHALL BE CONNECTED TO THE SIGNAL USING THE EXISTING WIRING. THIS ITEM IS NOT COMPENSATION FOR THE REMOVAL OF THE EXISTING PEDESTRIAN SIGNAL HEAD

PAYMENT FOR ITEM 632 PEDESTRIAN SIGNAL HEAD (LED) (COUNTDOWN), TYPE D2, AS PER PLAN SHALL BE MADE FOR THE NUMBER OF COMPLETE SIGNAL HEAD FURNISHED AND INSTALLED, INCLUDING ALL LABOR, EQUIPMENT, MATERIALS AND NEW ATTACHMENT HARDWARE

ITEM 632 - REMOVAL OF MISCELLANEOUS TRAFFIC SIGNAL ITEM, SIGNAL POLE AND MAST ARM

IN ADDITION TO THE REQUIREMENTS OF C&MS 632 AND 732 THIS ITEM SHALL INCLUDE THE REMOVAL OF THE EXISTING SIGNAL POLE, MAST ARM AND BASE. THE CONTRACTOR SHALL TAKE PRECAUTION NOT TO DAMAGE THE EXISTING WIRING AND POLES.

PAYMENT FOR ITEM 632 REMOVAL OF MISCELLANEOUS TRAFFIC SIGNAL ITEM SIGNAL POLE AND MAST ARM SHALL BE PER EACH REMOVED AND DISPOSED AND SHALL BE FULL COMPENSATION FOR ALL LABOR, MATERIALS, AND ALL OTHER INCIDENTALS NECESSARY TO COMPLETE THE WORK.

ITEM 632 - REMOVAL OF MISCELLANEOUS TRAFFIC SIGNAL ITEM,

IN ADDITION TO THE REQUIREMENTS OF C&MS 632 AND 732 THIS ITEM SHALL INCLUDE THE REMOVAL OF THE EXISTING PEDESTAL AND FOUNDATION. THE CONTRACTOR SHALL TAKE PRECAUTION NOT TO DAMAGE THE EXISTING WIRING AND POLES

PAYMENT FOR ITEM 632 REMOVAL OF MISCELLANEOUS TRAFFIC SIGNAL ITEM PEDESTAL SHALL BE PER EACH REMOVED AND DISPOSED AND SHALL BE FULL COMPENSATION FOR ALL LABOR, MATERIALS, AND ALL OTHER INCIDENTALS NECESSARY TO COMPLETE THE WORK.

ITEM 632 - REMOVAL OF MISCELLANEOUS TRAFFIC SIGNAL ITEM, PEDESTRIAN SIGNAL HEAD

IN ADDITION TO THE REQUIREMENTS OF C&MS 632 AND 732 THIS ITEM SHALL INCLUDE THE REMOVAL OF THE EXISTING PEDESRIAN SIGNAL HEAD MOUNTING BRACKETS AND CONDUIT RISER THE CONTRACTOR SHALL TAKE PRECAUTION NOT TO DAMAGE THE EXISTING WIRING AND POLES

PAYMENT FOR ITEM 632 REMOVAL OF MISCELLANEOUS TRAFFIC SIGNAL ITEM PEDESTRIAN SIGNAL HEAD SHALL BE PER EACH REMOVED AND DISPOSED AND SHALL BE FULL COMPENSATION FOR ALL LABOR, MATERIALS, AND ALL OTHER INCIDENTALS NECESSARY TO COMPLETE THE WORK.

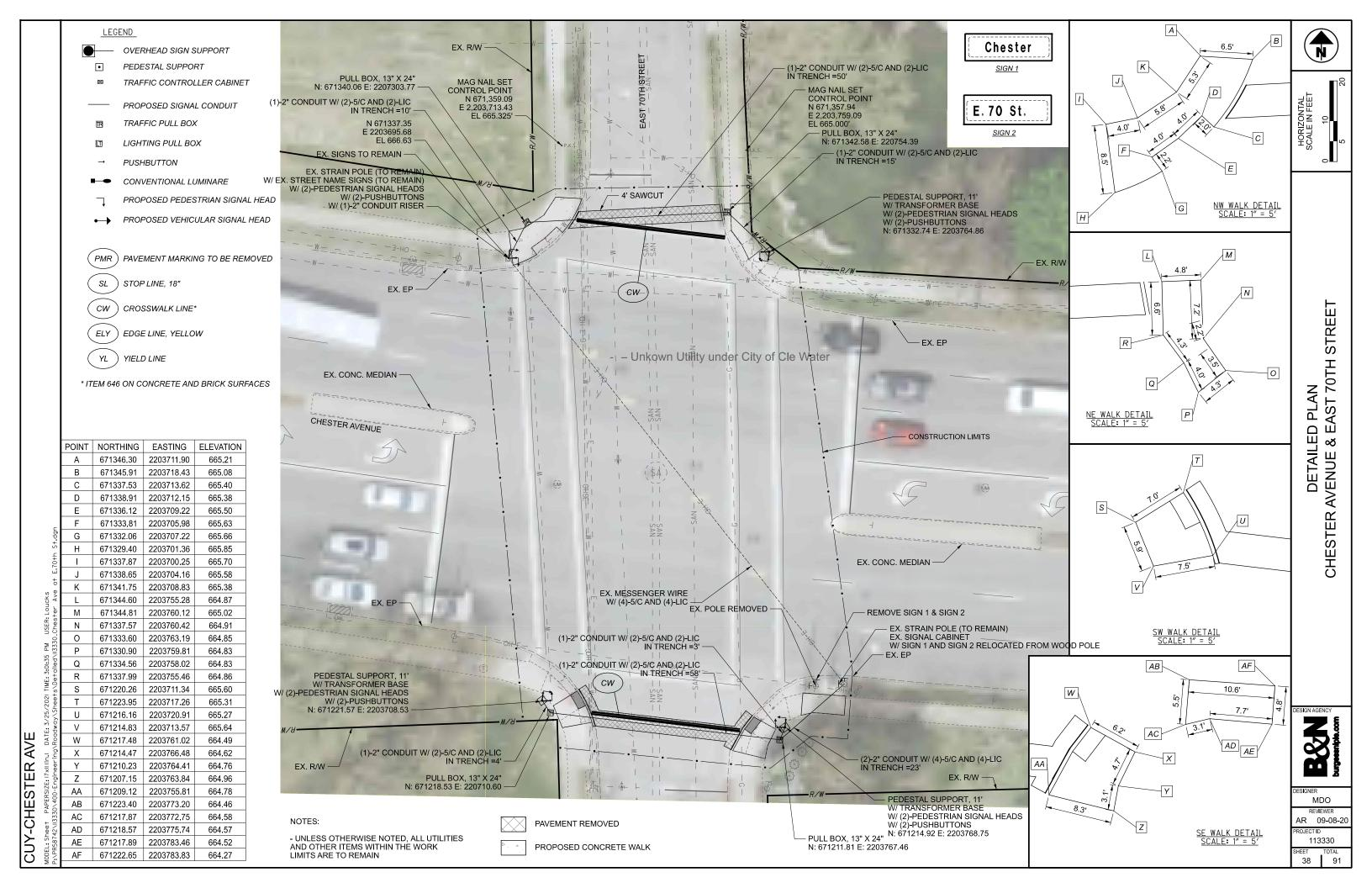
ITEM 632 - REMOVAL OF MISCELLANEOUS TRAFFIC SIGNAL ITEM,

IN ADDITION TO THE REQUIREMENTS OF C&MS 632 AND 732 THIS ITEM SHALL INCLUDE THE REMOVAL OF THE EXISTING PUSHBUTTON AND MOUNTING HARWARE. THE CONTRACTOR SHALL TAKE PRECAUTION NOT TO DAMAGE THE EXISTING WIRING

PAYMENT FOR ITEM 632 REMOVAL OF MISCELLANEOUS TRAFFIC SIGNAL ITEM PUSHBUTTON SHALL BE PER EACH REMOVED AND DISPOSED AND SHALL BE FULL COMPENSATION FOR ALL LABOR. MATERIALS, AND ALL OTHER INCIDENTALS NECESSARY TO COMPLETE THE WORK.

RPT

AR 09-08-20 113330



DATE: 3/25/2021 TIME: 3:02:35

LEGEND

OVERHEAD SIGN SUPPORT

PEDESTAL SUPPORT

TRAFFIC CONTROLLER CABINET

PROPOSED SIGNAL CONDUIT

TRAFFIC PULL BOX

LIGHTING PULL BOX

PUSHBUTTON

CONVENTIONAL LUMINARE

PROPOSED PEDESTRIAN SIGNAL HEAD

PROPOSED VEHICULAR SIGNAL HEAD

PMR PAVEMENT MARKING TO BE REMOVED

SL STOP LINE, 18"

CW CROSSWALK LINE*

ELY EDGE LINE, YELLOW

YL Ì YIELD LINE

* ITEM 646 ON CONCRETE AND BRICK SURFACES





W11-2-36

W16-7PL-24



CROSSWALK



HERE TO A

R1-5-36

SIGN 3

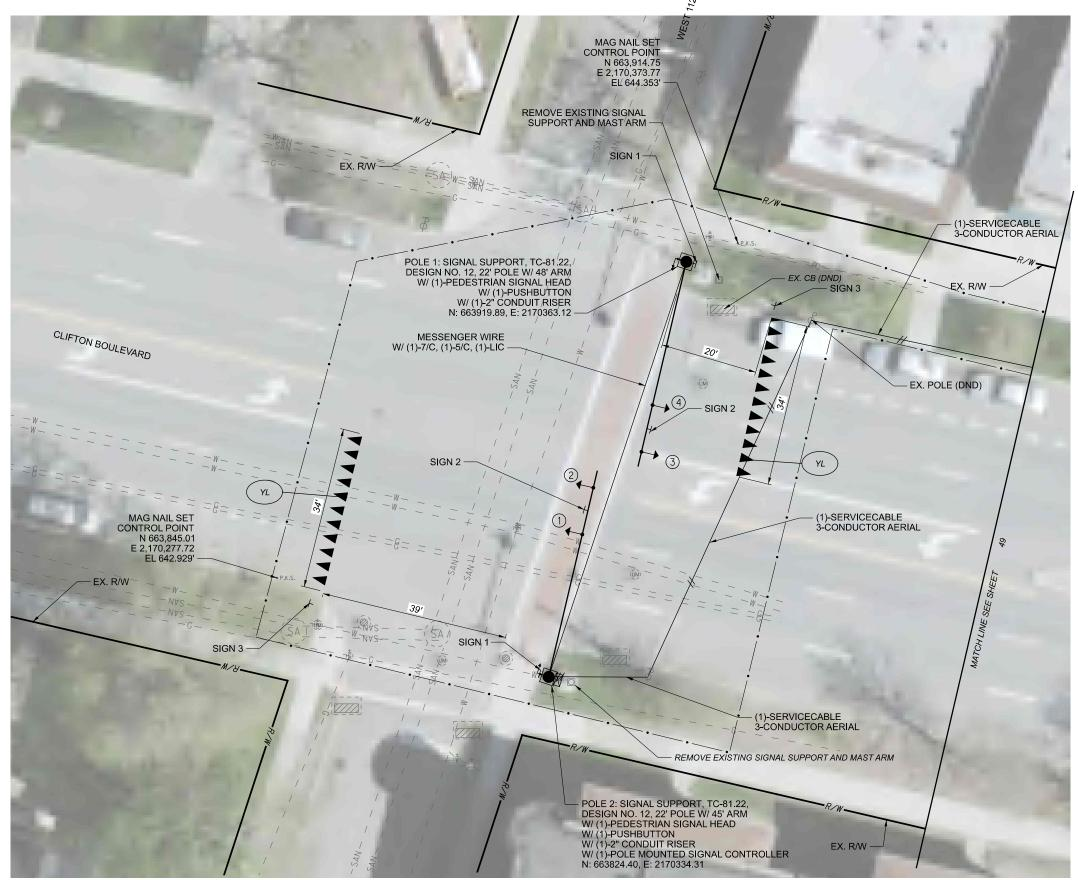
SIGN 1

SIGN 2

LED SIGNAL HEADS

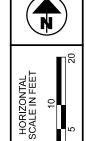


1234



NOTES:

- UNLESS OTHERWISE NOTED, ALL UTILITIES AND OTHER ITEMS WITHIN THE WORK LIMITS ARE TO REMAIN



DIAGRAMMATIC PLAN 112TH STREET & CLIFTON BOULEVARD

WEST

MDO AR 09-08-20 113330 48 91

DATE: 3/25/2021 TIME: 3:05:15

LEGEND

OVERHEAD SIGN SUPPORT

PEDESTAL SUPPORT

TRAFFIC CONTROLLER CABINET

PROPOSED SIGNAL CONDUIT

TRAFFIC PULL BOX

LIGHTING PULL BOX

PUSHBUTTON

CONVENTIONAL LUMINARE

PROPOSED PEDESTRIAN SIGNAL HEAD

PROPOSED VEHICULAR SIGNAL HEAD

(PMR) PAVEMENT MARKING TO BE REMOVED

SL STOP LINE, 18"

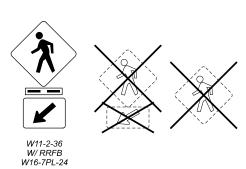
(cw)CROSSWALK LINE*

(ELY) EDGE LINE, YELLOW

YL YIELD LINE

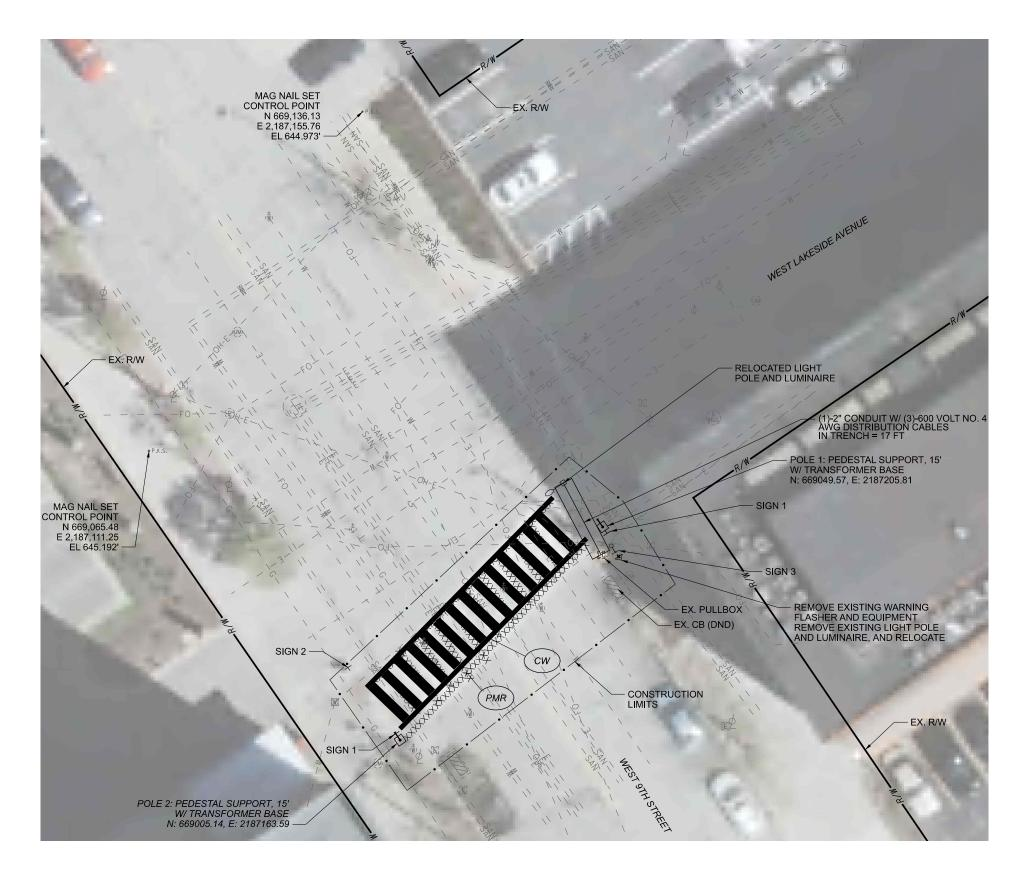
<u>SIGN 1</u>

^{*} ITEM 646 ON CONCRETE AND BRICK SURFACES



SIGN 2

SIGN 3





- UNLESS OTHERWISE NOTED, ALL UTILITIES AND OTHER ITEMS WITHIN THE WORK LIMITS ARE TO REMAIN

HORIZONTAL SCALE IN FEET

DIAGRAMMATIC PLAN STREET & WEST LAKESIDE AVENUE

WEST 9TH



MDO AR 12/4/2020

113330 63 TOTAL 91

TIME: 3:30:35 2021

CENTER POINT BEGIN CURVE (PC) END CURVE (PT) CURVE NO. **RADIUS** NORTHING EASTING NORTHING **EASTING** ELEV. (TOC) NORTHING EASTING 672380.26 2215566,62 672385.26 2215566,53 672383,85 2215570.10 718.40 C1 5.0' 718.25 C2 5.0' 672382.43 2215578.77 672378.83 2215575.29 718.71 672377.43 2215578.85 718.86 C3 10.0' 672382.70 2215594.62 672377.70 2215594.71 719.27 672379.22 2215598.22 719.31 C4 2215606.83 672384.42 2215603.24 672385.94 2215606.75 719.32 10.0' 672380.94 719.28 C5 10.0' 672347.73 2215595.05 672347.55 2215585.06 718.91 672357.73 2215594.89 719.28 C6 2215599.69 672357.80 2215599.61 2215603.17 719.42 5.0' 672352.81 719.38 672356.40 C7 672355.01 672351.41 2215608.33 2215611.89 719.41 5.0' 2215611.80 719.37 672350.01

40.2'

15.9'

PT 3.1'

C2

C5

6.0'

8.6'

6.0'

6.0'

PAVEMENT REMOVED

PROPOSED CONCRETE WALK

4.0'

C6

C1

P.T.

NORTH CURB RAMP & WALK DETAIL SCALE: 1" = 5'

C7

SOUTH CURB RAMP & WALK DETAIL

<u> SCALE: 1" = 5</u>

16.7'

3.0'

6.0'

EX. R/W ELEV. (TOC)

MAG NAIL SET CONTROL POINT N 672,393.05 E 2,215,554.45

EL 718.246'

PROPOSED MANHOLE CONTRACTOR SHALL RECONSTRUCT EXISTING CATCH BASIN TO A MANHOLE. CONTRACTOR SHALL USE EXTREME CARE TO NOT DISTURB ANY UTILITIES NEAR THE EXISTING STRUCTURE. CONTRACTOR SHALL ALSO TAKE CARE TO ENSURE NO VERTICAL DIFFERENCES BETWEEN THE MANHOLE LID AND THE CURB RAMP LANDING. ADDITIONAL QUANTITIES ARE SHOWN IN THE GENERAL NOTES FOR PAVEMENT WARPING TO ENSURE POSITIVE DRAINAGE.

ADA LANDING 48:1 MAX

EX. GAS VALVE (ATG, BY OTHERS)

2'SAW CUT

CURB RAMP

TYPE CR-1

PROPOSED MANHOLE (LOCATION

EX. CATCH BASIN (TBR)

SEE NOTE THIS SHEET

EX. WATER VALVE (ATG)

CURB RAMP TYPE CR-

CURB RAME

EX. GAS VALVE

(ATG, BY OTHERS)

TYPE CR-1

N 672,334.36 E 2,215,585.28

E 2,215,593.90

EL 719.35

EL 718.98'

EX. TREE (DND) -

EX. GAS VALVE (ATG, BY OTHERS) -

EX. POLE (DND)

N 672,385.76

E 2,215,566.92

EX. R/W

NOTES:

EX. GAS VALVE (ATG, BY OTHERS)

EX. TREE (DND)

EL 719.62'

N 672,392.91

/E 2,215,606.75

MAG NAIL SET CONTROL POINT

MAYFIELD ROAD

N 672,350.11 E-2,215,617.86

EL 719.90'

N 672.399.92

E 2,215,619.51 EL 719.921'

E 2,215,606.75

2' SAW CUT

PROP. EP

N 672,344.11

EL 719.93'

E 2,215,617.86

N 672,343.83 E 2,215,601.19 EL MATCH EX.

N 672,340.81 E 2,215,601.19

EL 719.56 ADA LANDING 48:1 MAX

- UNLESS OTHERWISE NOTED, ALL UTILITIES AND OTHER ITEMS WITHIN THE WORK LIMITS ARE TO REMAIN

- CONTRACTOR TO CONFIRM TIE-IN ELEVATIONS FOR WAL AND CURB REPLACEMENT OUTSIDE OF SURVEY LIMITS. CONTRACTOR TO MATCH EXISTING ELEVATION AT LOCATIONS CALLED OUT ON THE SHEET.

HORIZONTAL SCALE IN FEE

MAYFIELD ROAD & MURRAY HILL ROAD

DETAILED PLAN - ROADWAY

MDO

AR 12/4/2020

113330