

ODOT DISTRICT 12 VERTICAL CLEARANCE SURVEY FORM

PROJECT NUMBER:

STRUCTURE FILE NUMBER:

BRIDGE NUMBER (C-R-S):

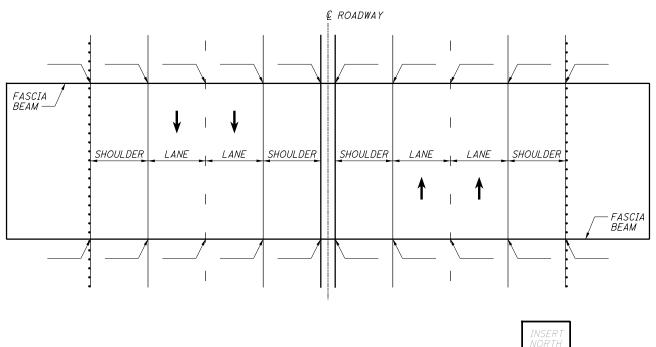
FEATURED INTERSECTION:

MEASURED BY:

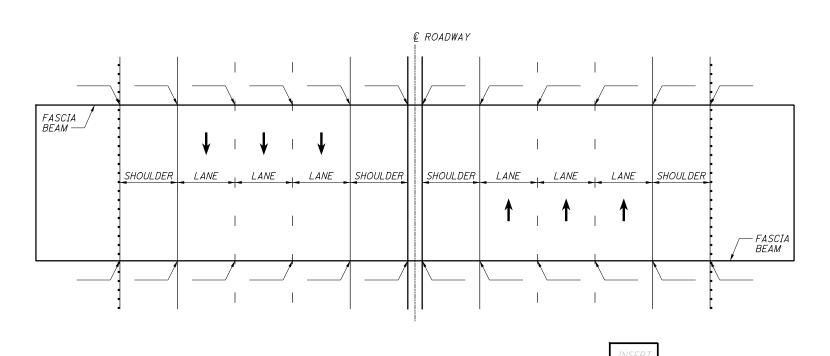
DATE MEASURED:

NOTES

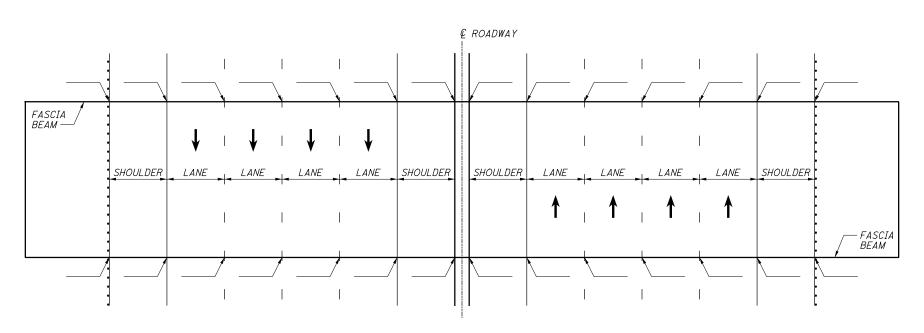
- 1. AN OHIO PROFESSIONAL SURVEYOR SHALL USE THIS FORM, WHERE APPLICABLE, TO DOCUMENT ALL VERTICAL CLEARANCE MEASUREMENTS. WHERE THIS FORM IS NOT APPLICABLE, THE MEASUREMENTS SHALL BE DOCUMENTED ON A CONTACTOR-DEVELOPED FORM THAT CLOSELY RESEMBLES THIS FORM AND ACCURATELY DEPICTS THE BRIDGE AND THE LANE AND SHOULDER CONFIGURATION OF THE ROADWAY THAT PASSES BELOW THE BRIDGE. ADDITIONAL MEASUREMENTS MAY BE NECESSARY TO CAPTURE ACTUAL MINIMUM VERTICAL CLEARANCE.
- 2. THE COMPLETED FORM SHALL BEAR THE STAMP OR SEAL OF THE OHIO PROFESSIONAL SURVEYOR WHO HAS TAKEN THE MEASUREMENTS.
- 3. FOR UN-DIVIDED ROADWAYS, USE ONE-HALF OF THE APPLICABLE DRAWING.



PLAN - FOUR LANE DIVIDED ROADWAY



PLAN - SIX LANE DIVIDED ROADWAY



PLAN - EIGHT LANE DIVIDED ROADWAY

INSERT NORTH ARROW