D04-SP-FY2021(EAST)

STATE OF OHIO DEPARTMENT OF TRANSPORTATION

D04 SP FY2021 (EAST)

ASHTABULA COUNTY

CITY OF ASHTABULA, ASHTABULA, CHERRY, DORSET, & PLYMOUTH TOWNSHIPS

MAHONING COUNTY

CITY OF YOUNGSTOWN, AUSTINTOWN, BEAVER, BERLIN, BOARDMAN, COITSVILLE & MILTON TOWNSHIPS.

LOCATION MAP

SEE SHEETS 2-3 FOR

LOCATION MAPS

LATITUDE: 41°8'50" LONGITUDE: 80°53'11"

DESIGN DESIGNATION

RODYEYYY NASY DIKSION FUNCYIONAL OLASKIFIKATIONYY RURAL MAJOR COLLECTOR ATB-193 (7.76-11.33) NO RURAL OTHER FREEWAY AND EXPRESSWAY ATB-11 (22.16-29.04) YES MAH-680 (0.00-11.80) YES URBAN INTERSTATE MAH-422 (7.58-10.14) YES RURAL PRINCIPAL ARTERIAL MAH-164 (0.00-3.59) RURAL MAJOR COLLECTOR MAH-534 (8.60-13.78) RURAL MAJOR COLLECTOR

INDEX OF SHEETS:

 TITLE SHEET
 1

 LOCATION MAP
 2-3

 GENERAL NOTES
 4

 MAINTANENCE OF TRAFFIC
 5-6

 GENERAL SUMMARY
 7

DESIGN EXCEPTIONS

NONE

ADA DESIGN WAIVERS

NON

Contact Two Working Days Before You Dig OHIO 811, org Before You Dig

OHIO811, 8-1-1, or 1-800-362-2764 (Non members must be called directly)

PLAN PREPARED BY:
ODOT DISTRICT 4, PLANNING & ENGINEERING
2088 S. ARLINGTON ROAD
AKRON, OH 44306

							G/ 20// 10/1/10/10	7 110 17070110
	BP-3.1	01/17/20	TC-65.11	7/21/17			800-2020 1/15/21	
	BP-5.1	1/18/19	TC-71.10	1/19/18			821 4/20/12	
							832 10/19/18	
I FNISINFERS SEAL I	MT-95.30	7/19/19			•		921 4/20/12	
	MT-95.31	7/19/19			•			•
REBECCA MOCARSKI E-68469 B-0NAL	MT-95.32	4/19/19			•			•
	MT-97.10	4/19/19			•			
	MT-97.11	1/20/17			•			
	MT-99.20	4/19/19						
	MT-101.90	7/17/20						
	MT-105.10	1/17/20						
	TC-41.20	10/18/13						
	TC-52.10	10/18/13						
SIGNED: Release M. Morati	TC-52.20	7/20/18						
DATE: 1/5/21	TC-65.10	1/17/14						
<u> </u>						 ·		

STANDARD CONSTRUCTION DRAWINGS

FEDERAL PROJECT NUMBER

NON-FEDERAL

RAILROAD INVOLVEMENT

NONE

PROJECT DESCRIPTION

FY 2021 PAVEMENT PREVENTATIVE
MAINTENANCE ON VARIOUS ROUTES IN
MAHONING AND ASHTABULA COUNTIES.

EARTH DISTURBED AREAS

PROJECT EARTH DISTURBED AREA:
ESTIMATED CONTRACTOR EARTH DISTURBED AREA:
NOTICE OF INTENT EARTH DISTURBED AREA:

N/A [MAINTENANCE PROJECT] N/A [MAINTENANCE PROJECT] N/A [MAINTENANCE PROJECT]

LIMITED ACCESS

THIS IMPROVEMENT IS ESPECIALLY DESIGNED FOR THROUGH TRAFFIC AND HAS BEEN DECLARED A LIMITED ACCESS HIGHWAY OR FREEWAY BY ACTION OF THE DIRECTOR IN ACCORDANCE WITH THE PROVISIONS OF SECTION 5511.02 OF THE OHIO REVISED CODE.

2019 SPECIFICATIONS

SUPPLEMENTAL

SPECIFICATIONS PROVISIONS

SPECIAL

THE STANDARD SPECIFICATIONS OF THE STATE OF OHIO, DEPARTMENT OF TRANSPORTATION, INCLUDING SUPPLEMENTAL SPECIFICATIONS LISTED IN THE PLANS AND CHANGES LISTED IN THE PROPOSAL SHALL GOVERN THIS IMPROVEMENT.

I HEREBY APPROVE THESE PLANS AND DECLARE THAT THE MAKING OF THIS IMPROVEMENT WILL NOT REQUIRE THE CLOSING TO TRAFFIC OF THE HIGHWAY AND THAT PROVISIONS FOR THE MAINTENANCE AND SAFETY OF TRAFFIC WILL BE AS SET FORTH ON THE PLANS AND ESTIMATES.

DESIGN AGE



BKT
REVIEWER
RMM MM-DD-Y

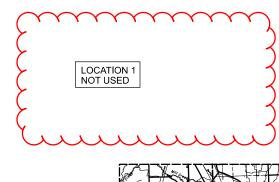
PROJECT ID

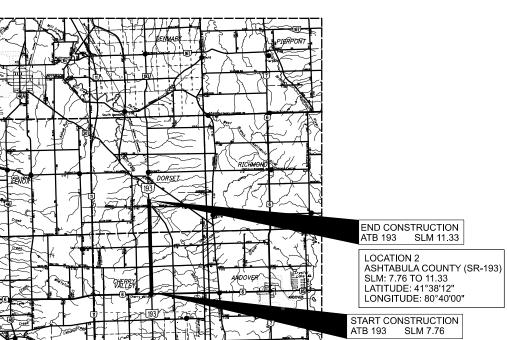
111619
SHEET TOTAL

P.1

APPROVED ______ DIRECTOR, DEPARTMENT OF TRANSPORTATION







LOCATION MAPS ASHTABULA COUNTY

BKT REVIEWER RMM MM-DD-Y

111619

SHEET TOTAL P.2 7

UTILITIES

THE CONTRACTOR SHALL USE THE FOLLOWING PROCEDURE AT EACH LOCATION WHERE WORK IS PERFORMED, IN ACCORDANCE WITH SECTIONS 105.07 AND 107.16 IN THE CONSTRUCTION AND MATERIALS SPECIFICATIONS.

THE CONTRACTOR SHALL NOTIFY THE PROJECT ENGINEER, THE OHIO UTILITIES PROTECTION SERVICE (OUPS), THE OHIO & GAS PROCEDURES UNDERGROUND PROTECTION SERVICE (OGPUPS), THE OHIO DEPARTMENT OF TRANSPORTATION DISTRICT 4 HEADQUARTERS AND ALL NON REGISTERED UTILITY OWNERS AT LEAST TWO (2) WORKING DAYS PRIOR TO COMMENCING CONSTRUCTION OPERATIONS IN ALL AREAS.

OUPS 1-800-362-2764 (CONTACT LIMITED BASIS PARTICIPANTS DIRECTLY) OGPUPS 1-800-925-0988 ODOT 330-786-2267 MICHELLE CHANEY

THE LOCATION OF EXISTING UNDERGROUND UTILITIES ARE NOT SHOWN ON THE PLANS, BUT CAN BE OBTAINED FROM THE OWNERS OF THE UTILITIES. THE CONTRACTOR IS RESPONSIBLE FOR ANY DAMAGE TO UTILITIES.

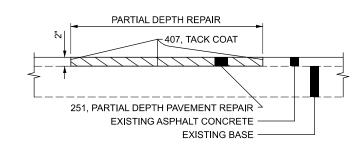
WORK LIMITS

THE WORK LIMITS SHOWN ON THESE PLANS ARE FOR PHYSICAL CONSTRUCTION ONLY. PROVIDE THE INSTALLATION AND OPERATION OF ALL WORK ZONE TRAFFIC CONTROL AND WORK ZONE TRAFFIC CONTROL DEVICES REQUIRED BY THESE PLANS WHETHER INSIDE OR OUTSIDE THESE WORK LIMITS.

ITEM 251 - PARTIAL DEPTH PAVEMENT REPAIR (441)

A QUANTITY OF THIS ITEM SHALL BE PROVIDED FOR USE AS DIRECTED BY THE ENGINEER. THE ITEM SHALL CONSIST OF REPAIRING EXISTING LOCATIONS EXHIBITING SURFACE DETERIORATION AND PLACING ITEM 441 ASPHALT CONCRETE, SURFACE COURSE, TYPE 1, (448), PG64-22. MINIMUM WIDTH IS 2'. IT IS NOT THE INTENT TO REPAIR EVERY DETERIORATED AREA WITHIN THE PROJECT. THE ENGINEER SHALL DETERMINE WHICH AREAS ARE TO BE REPAIRED. PAYMENT SHALL BE BASED ON THE ACTUAL NUMBER OF SQUARE YARDS OF PAVEMENT REPAIR. THE FOLLOWING ESTIMATED QUANTITY HAS BEEN CARRIED TO THE GENERAL SUMMARY:

251, PARTIAL DEPTH PAVEMENT REPAIR (441), 14,700 SQ. YD.



BREAKDOWN OF TOTAL BY LOCATION

LOCATION 1 NOT USED

LOCATION 2

ATB-193: NB AND SB FROM US 6 TO MARRIAN RD. [SLM 7.76-11.33] 251, PARTIAL DEPTH PAVEMENT REPAIR (441), 12,450 SQ. YD.

LOCATHON 3 MAH-680: SR-11 TO US-224 [SLM 0.00-11.80]

251, PARTIAL DEPTH PAVEMENT REPAIR (441), 1,650 SQ. YD.

LOCATION 4

MAH-534: US 224 to I-76 [SLM 8.60-13.78] 251, PARTIAL DEPTH PAVEMENT REPAIR (441), 600 SQ. YD.

PAVEMENT MARKINGS

THE FOLLOWING QUANTITIES HAVE BEEN PROVIDED TO BE USED AS DIRECTED BY THE PROJECT ENGINEER TO MATCH EXISTING PAVEMENT MARKINGS.

THE UNIT BID PRICES ON THESE PAY ITEMS WILL NOT BE ADJUSTED AS PER CMS 104.02.D.

ITEM 642 - EDGE LINE, 6", TYPE 1	3 MILES
ITEM 642 - LANE LINE, 6", TYPE 1	1 MILE
ITEM 642 - STOP LINE, TYPE 1	50 FT
ITEM 642 - CHANNELIZING LINE, 8", TYPE 1	100 FT
ITEM 642 - CHANNELIZING LINE, 12", TYPE 1	500 FT
ITEM 642 - CENTER LINE, TYPE 1	2 MILES

LOCATION 5 - MAH-422 (FROM SR 616 TO PA LINE)

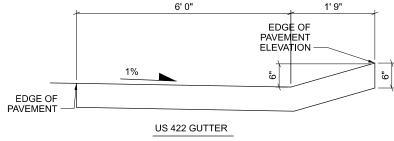
THE EXISTING GUTTER ON MAH-422 FROM SLM 7.58 TO SLM 10.14 SHALL BE REPAIRED. IT IS NOT THE INTENT TO REPAIR EVERY DETERIORATED SECTION WITHIN THE PROJECT LIMITS. THE ENGINEER SHALL DETERMINE WHICH AREAS ARE TO BE REPAIRED. THE FOLLOWING QUANTITIES SHALL BE USED TO REPAIR THE EXISTING GUTTER

ITEM 202, CURB & GUTTER REMOVED, AS PER PLAN, 1,000 FT ITEM 452, 6" NON-REINFORCED CONCRETE PAVEMENT, CLASS QC 1P, AS PER PLAN, 862 SY

ITEM 659. SEEDING AND MULCHING, 223 SY

ITEM 452 - 6" NON-REINFORCED CONCRETE PAVEMENT, CLASS QC 1P, AS PER PLAN

THIS ITEM SHALL BE USED TO REPAIR THE EXISTING CONCRETE GUTTER ON US-422 IN MAHONING COUNTY. THE PAVEMENT SHALL BE PLACED AS SHOWN IN THE DETAIL BELOW.



ITEM 621 - RAISED PAVEMENT MARKER REMOVAL

THE FOLLOWING ESTIMATED QUANTITIES HAVE BEEN PROVIDED AND SHALL BE USED AS DIRECTED BY THE ENGINEER FOR THE REMOVAL AND DISPOSAL OF EXISTING RAISED PAVEMENT MARKERS THAT ARE WITHIN THE LIMITS OF THE PAVEMENT REPAIRS AS NEEDED.

ALL EQUIPMENT, MATERIALS, AND LABOR REQUIRED TO PERFORM THIS WORK SHALL BE INCLUDED UNDER THE CONTRACT BID PRICE QUANTITY THAT WILL BE CARRIED TO THE GENERAL SUMMARY:

621, RAISED PAVEMENT MARKER REMOVED, 10 EACH

RAIL CROSSING

NO WORK SHALL OCCUR WITHIN ANY RAILROAD RIGHT OF WAY.

ITEM 611 - CATCH BASIN ADJUSTED TO GRADE ITEM 611 - MANHOLE ADJUSTED TO GRADE

THE FOLLOWING QUANTITY HAS BEEN CARIED TO THE GENERAL SUMMARY AND IS TO BE USED AS DIRECTED BY THE ENGINEER TO ADJUST EXISTING CATCH BASINS TO GRADE.

611, CATCH BASIN ADJUSTED TO GRADE, 5 EACH 611, MANHOLE ADJUSTED TO GRADE, 5 EACH

PAVEMENT REPAIRS NEAR SIGNALS

THE CONTRACTOR SHALL CONTACT MICHELLE CHANEY AT 330-786-2267 SHOULD ANY WORK BE DONE WITHIN 500' OF ANY SIGNAL.

ASHTABULA AND WEST BRANCH ASHTABULA STATE SCENIC RIVERS:

THE CONTRACTOR SHALL NOT DISCHARGE TOXIC OR HAZARDOUS MATERIALS SUCH AS SEALANTS, PAINT, SOLVENTS, CLEANING AGENTS, EARTHEN MATERIALS, WASTE-WATER, FUELS, OR DEBRIS OF ANY KIND TO A SCENIC RIVER, ITS TRIBUTARIES, OR DRAINAGE WAYS. IF REFUELING OF IMMOBILE EQUIPMENT IS NECESSARY WITHIN THE FLOODPLAIN OR NEAR ANY TRIBUTARY DRAINAGE WAYS, DITCHES, OR STREAMS, THE CONTRACTOR SHALL PROVIDE SECONDARY CONTAINMENT WITH ENOUGH CAPACITY TO COMPLETELY CONTAIN AND COLLECT ALL POTENTIAL LIQUID WASTES IN THE EVEN OF A SPILL.

ANY AND ALL CONSTRUCTION DEBRIS, EARTHEN DEBRIS, EXCESS
ASPHALT OR CONCRETE, WOOD DEBRIS FROM CLEARING, EXCESS
FILL MATERIAL, AND TRASH SHOULD BE DISPOSED OF AT AN
APPROVED UPLAND SITE OR LAND FILL ABOVE FEMA 100-YEAR
FLOOD ELEVATIONS. DISPOSAL OF ANY SUCH MATERIALS WITHIN
1,000 FEET OF THE ASHTABULA STATE SCENIC RIVER AND THE WEST
BRANCH - ASHTABULA STATE SCENIC RIVER IS PROHIBITED.

THE CONTRACTOR SHALL KEEP ALL IDLE EQUIPMENT, FUELS, LUBRICANTS, AND ANY STORAGE FOR/OF POTENTIALLY TOXIC OR HAZARDOUS MATERIALS OUT OF THE FEMA DESIGNATED SPECIAL FLOOD HAZARD AREA AND NOT WITHIN 1,000 FEET OF THE ASHTABULA STATE SCENIC RIVER AND THE WEST BRANCHASHTABULA STATE SCENIC RIVER.

IN ACCORDANCE WITH ORC 3750.06, REPORTABLE SPILL MUST BE REPORTED TO THE LOCAL FIRE DEPARTMENT (911), THE LOCAL EMERGENCY COORDINATOR MIKE FITCHET/ASHTABULA COUNTY (440-576-0055) AND DENNIS O'HARA/MAHONING COUNTY (330-716-4685), AND THE OHIO SPILL LINE (1-800-282-9378).

THE CONTRACTOR SHALL NOTIFY THE PROJECT ENGINEER 40 DAYS PRIOR TO WORK WITHIN 1,000 FEET OF THE ASHTABULA STATE SCENIC RIVER AND THE WEST BRANCH - ASHTABULA STATE SCENIC RIVER. THE PROJECT ENGINEER SHALL NOTIFY THE DISTRICT ENVIRONMENTAL COORDINATOR 35 DAYS PRIOR TO WORK WITHIN 1,000 FEET OF THE STATE SCENIC RIVER. THE DISTRICT ENVIRONMENTAL COORDINATOR SHALL COORDINATE WITH ODNR SCENIC RIVERS A MINIMUM OF 30 DAYS PRIOR TO ANY WORK WITHIN 1,000 FEET OF THE ASHTABULA STATE SCENIC RIVER AND THE WEST BRANCH - ASHTABULA STATE SCENIC RIVER.

DESIGN AGENC



BKT REVIEWER RMM MM-DD-Y

> 111619 ET TOTAL

P.4 7

.c+. iv Aw. OSEN. inpategari jects\District 04_D04\111619\400-Engineering\Roadway\Sheets\111619_GN0

Sheet PAPERSIZE: 1741 (in.) DATE: 4/13/2011 TIME: 8:24:10 AM USER: mpala delena bankar comodaiode.com/Oncommaniant deline Principal Comodaiode.com/Oncommani