END PROJECT STA. 527+60

> LOCATION MAP SCALE: 1" = 1 MILE

LATITUDE: 39°12'12" N

LONGITUDE: 84°34'53" W

PLAN PREPARED BY:

PORTION TO BE IMPROVED INTERSTATE & DIVIDED HIGHWAY UNDIVIDED STATE & FEDERAL ROUTES OTHER ROADS

#### DESIGN DESIGNATION

CURRENT ADT (2024)	23,463	
DESIGN YEAR ADT (2044)	28,600	
DESIGN HOURLY VOLUME (2044)	2,400	
DESIGN SPEED	35 MPH	
LEGAL SPEED	35 MPH	
DESIGN FUNCTIONAL CLASSIFICATION	PRINCIPAL	ARTERIAL

# STATE OF OHIO DEPARTMENT OF TRANSPORTATION

# HAM-U.S. 27-10.18 SIDEWALKS

## **GREEN TOWNSHIP** HAMILTON COUNTY

#### INDEX OF SHEETS:

TITLE SCHEMATIC PLAN TYPICAL SECTIONS GENERAL NOTES GENERAL & MAINTENANCE OF TRAFFIC NOTES MOT PLANS GENERAL SUMMARY	1 2 3 4 5 6–10 11–12
SUBSUMMARIES: ROADWAY MAINTENANCE OF TRAFFIC MARKING DRAINAGE DRIVE SIGN & PAVEMENT MARKING EARTHWORK	13 14 15 16 17 18
PROJECT SITE PLAN PLAN & PROFILE CROSS SECTIONS DRIVEWAY PROFILES MISCELLANEOUS DETAILS TRAFFIC CONTROL PLANS CURB RAMP DETAILS RIGHT OF WAY	19 20-23 24-404 41-47 48 49-51 52-54 55-68

STANDARD CONSTRUCTION DRAWINGS

#### PROJECT DESCRIPTION

REPLACING CURB & INSTALLATION OF 8' SIDEWALK BEHIND CURB ON BOTH SIDES OF COLERAIN AVE.

#### EARTH DISTURBED AREAS

PROJECT EARTH DISTURBED AREA: 1.65 ESTIMATED CONTRACTOR EARTH DISTURBED AREA: 0.125 NOTICE OF INTENT EARTH DISTURBED AREA: 1.775

#### 2023 SPECIFICATIONS

THE STANDARD SPECIFICATIONS OF THE STATE OF OHIO, DEPARTMENT OF TRANSPORTATION, INCLUDING CHANGES AND SUPPLEMENTAL SPECIFICATIONS LISTED IN THE PROPOSAL SHALL GOVERN THIS IMPROVEMENT.

I HEREBY APPROVE THESE PLANS AND DECLARE THAT THE MAKING OF THIS IMPROVEMENT WILL NOT REQUIRE THE CLOSING TO TRAFFIC OF THE HIGHWAY AND THAT PROVISIONS FOR THE MAINTENANCE AND SAFETY WILL BE AS SET FORTH ON PLANS AND ESTIMATES.

#### DESIGN EXCEPTIONS


NONE REQUIRED

#### ADA DESIGN WAIVERS

REQUIRED

UNDERGROUND UTILITIES Contact Two Working Days Before You Dig HH **OHIO811.** org ✓ Before You Dig

OHIO811, 8-1-1, or 1-800-362-2764 (Non members must be called directly)



BEGIN PROJECT

STA. 510+06

SPECIFICATIONS DM-1.2 7/16/21 BP-3.1 1/19/24 800 1/19/24 BP - 4.17/19/13 7/16/21 CB-3832 7/21/23 7/15/22 BP - 5.1895 4/18/14 BP - 7.11/19/24 995 7/17/15 MT-95.31 7/19/19 TC-41.20 10/18/13 MT-95.50 7/21/17 TC-41.30 4/21/23 MT-101.90 7/17/20 SPECIAL TC-42.20 10/18/13 MT-105.10 1/17/20 PROVISIONS TC-52.20 1/15/21 MT-110.10 7/19/13 TC-74.10 7/21/23 4357 Harrison Avenue, Suite 100, Cincinnati, Ohio 45211 (513) 721-5500 FAX (513) 721-0607

DISTRICT DEPUTY DIRECTOR

SUPPLEMENTAL

Tammy-K. Campbell, P.E.

DIRECTOR, DEPARTMENT OF TRANSPORTATION

HAM-U.S

LATITUDE: 39°12'12" N LONGITUDE: 84°34'53" W

LOCATION MAP

#### CONVENTIONAL SYMBOLS

*∮ EX. LIGHT POLE* 

*♦ EX. UTILITY POLE* 

← F EX. POLE W/GUY ANCHOR

(w) EX. WATER VALVE CHAMBER

EX. WATER METER BOX

å EX. FIRE HYDRANT

EX. WATER SERVICE BOX

🗓 EX. GAS SERVICE BOX

SIGN EX. SIGN

28"T ....

EX. BUSH

EX. TREE

EX. SANITARY MANHOLE

EX. STORM MANHOLE

 $\mathbb{D}$  EX. MANHOLE (ADJUST TO GRADE)

PROP. SANITARY MANHOLE

PROP. STORM MANHOLE
-----

PROP. CATCH BASIN

#### --- CONSTRUCTION LIMITS -EXISTING RIGHT OF WAY LINE EDGE OF EXISTING PAVEMENT EXISTING WATER LINE EXISTING GAS LINE -EXISTING TELEPHONE CONDUIT *= PROPOSED SANITARY* PROPOSED STORM PROPOSED PAVEMENT — PROPOSED WALK PROPOSED RIGHT OF WAY - PROPOSED SEWER EASEMENT ---- PROPOSED TEMPORARY CONSTRUCTION EASEMENT

# RIGHT OF WAY LEGEND SHEET HAM-U.S. 27-10.18

HAMILTON COUNTY
GREEN TOWNSHIP
SECTION 6, TOWN 2, FR. RANGE 2

#### INDEX OF SHEETS:

LEGEND SHEET	1
CENTERLINE PLAT	2
PROPERTY MAP	3
SUMMARY OF ADDITIONAL R/W	4-6
R/W TOPO & BOUNDARY	7-14

#### UTILITIES

LISTED BELOW ARE ALL UTILITIES LOCATED WITHIN THE PROJECT CONSTRUCTION LIMITS TOGETHER WITH THEIR RESPECTIVE OWNERS:

STORM SEWER:

TELEPHONE:

HAMILTON COUNTY PLANNING & DEVELOPMENT

- STORMWATER & INFRASTRUCTURE

HAMILTON COUNTY ENGINEER'S OFFICE

138 E COURT STREET - ROOM 800

CINCINNATI, OHIO 45202

223 W. GALBRAITH ROAD

CINCINNATI, OHIO 45215

CINCINNATI BELL INC.

201 E. FOURTH STREET

CINCINNATI, OHIO 45202

TELEPHONE: 513-946-4550

TELEPHONE: 513-946-8400

CABLE:

TIME WARNER CABLE COMMUNICATIONS 4720 CREEK ROAD CINCINNATI, OHIO 45242

TELEPHONÉ: 513-825-3154

TELEPHONE: 513-287-2454

ELECTRIC: DUKE ELECTRIC 139 EAST 4TH STREET, ROOM 467A CINCINNATI, OHIO 45202

GAS: DUKE GAS 139 EAST 4TH STREET, ROOM 460A CINCINNATI, OHIO 45202

TELEPHONE: 513-287-3636

SANITARY SEWER:
METROPOLITAN SEWER DISTRICT

METROPOLITAN SEWER DISTR 1600 GEST STREET CINCINNATI, OHIO 45204 TELEPHONE: 513-244-1355 WATERLINES:
GREATER CINCINNATI WATER WORKS
4747 SPRING GROVE AVE.
CINCINNATI, OH 45232
TELEPHONE: 513-591-7700

TELEPHONE: 513-344-7043

NOTES:
THE LOCATIONS OF THE UNDERGROUND UTILITIES SHOWN ON THE PLANS ARE AS

OBTAINED FROM THE OWNERS OF THE UTILITY AS REQUIRED BY SEC. 153.64 O.R.C.

### PROJECT DESCRIPTION

INSTALL 8 FT. SIDEWALK ON BOTH SIDES OF COLERAIN AVENUE, BLUE ROCK ROAD TO EARL/BYRNESIDE DRIVE.

#### PROJECT CONTROL

OHIO STATE PLANE COORDINATE SYSTEM, SOUTH ZONE, NAD 1983(86). BASED ON GPS OBSERVATION UTILIZING THE OHIO DOT VRS RTK NETWORK. ALL DISTANCES ARE GROUND DISTANCES. PROJECT GRID FACTOR (INCLUDING SCALE AND ELEVATION FACTORS) IS 0.999940952.

#### PLANS PREPARED BY:

FIRM NAME: JMA CONSULTANTS, INC.

R/W DESIGNER: JOHN R. GOEDDE

R/W REVIEWER: MARTIN D. WEBSTER

FIELD REVIEWER: JOHN R. GOEDDE

PRELIMINARY FIELD REVIEW DATE:

TRACINGS FIELD REVIEW DATE:

OWNERSHIP UPDATED BY: MARTIN D. WEBSTER

DATE COMPLETED: 03/03/2023
PLAN COMPLETION DATE: 03/09/2023

#### **LEGEND**

WD = WARRANTY DEED

WDV= WARRANTY DEED TO BE ACQUIRED IN

THE NAME OF "STATE OF OHIO, DEPARTMENT

OF TRANSPORTATION".

T = TEMPORARY CONSTRUCTION EASEMENT

TV = TEMPORARY CONSTRUCTION EASEMENT

TO BE ACQUIRED IN THE NAME OF

"STATE OF OHIO, DEPARTMENT OF

TRANSPORTATION".

#### STRUCTURE KEY

COMMERCIAL

RESIDENTIAL	
-------------	--

OUT-BUILDING

I, MARTIN D. WEBSTER, P.S., HAVE CONDUCTED A SURVEY OF THE EXISTING CONDITIONS FOR THE OHIO DEPARTMENT OF TRANSPORTATION IN JANUARY OF 2020. THE RESULTS OF THAT SURVEY ARE CONTAINED HEREIN. THE HORIZONTAL COORDINATES EXPRESSED HEREIN ARE BASED ON THE OHIO STATE PLANE COORDINATES SYSTEM, SOUTH ZONE, NAD 1983(86) BY GPS OBSERVATION UTILIZING THE OHIO DOT VRS RTK NETWORK. ALL DISTANCES ARE GROUND DISTANCES. PROJECT GRID FACTOR (INCLUDING SCALE AND ELEVATION FACTORS) IS 0.999940952. FURTHER MORE; I HAVE CALCULATED THE PROPOSED PROPERTY LINES, GROSS TAKE, PRESENT ROADWAY OCCUPIED (PRO), NET TAKE AND NET RESIDUE; AS WELL AS PREPARED THE LEGAL DESCRIPTIONS NECESSARY TO ACQUIRE THESE PARCELS AS SHOWN HEREIN. AS A PART OF THIS PROJECT I HAVE DETERMINED THE LOCATIONS OF THE EXISTING PROPERTY LINES FOR PROPERTY TAKES CONTAINED HEREIN. THE CENTERLINE MONUMENTATION CALLED FOR HEREIN WILL BE SET UNDER MY DIRECT SUPERVISION DURING THE CONSTRUCTION OF THIS PROJECT. THIS WORK WILL BE DONE IN ACCORDANCE WITH OAC 4733-37 AS CITED BELOW. ALL OF MY WORK CONTAINED HEREIN WAS CONDUCTED IN ACCORDANCE WITH OHIO ADMINISTRATIVE CODE 4733-37 COMMONLY KNOWN AS MINIMUM STANDARDS FOR BOUNDARY SURVEY IN THE STATE OF OHIO UNLESS SO NOTED. THE WORDS I AND MY AS USED HEREIN ARE TO MEAN THAT EITHER MYSELF OR SOMEONE WORKING FOR ME UNDER MY DIRECT CONTROL OR SUPERVISION.

MARTIN D. WEBSTER, P.S.

OHIO PROFESSIONAL LAND SURVEYOR #7620

SURVEYORS SEAL:



SIGNED:

TE: <u>3/4/24</u>

13500

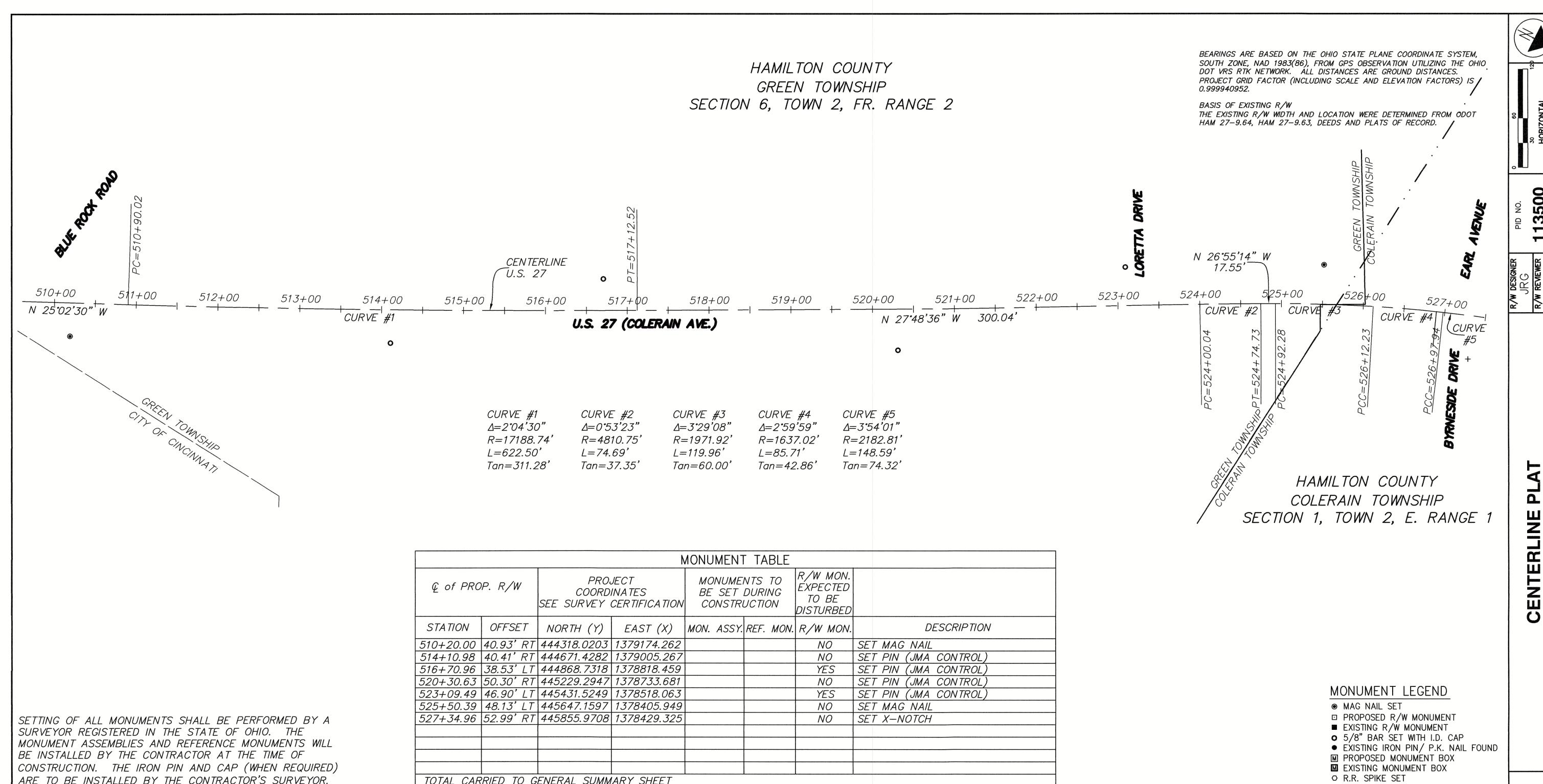
H PID NO

R/W DESIGNER JRG R/W REVIEWER FIP

GHT OF WAY GEND SHEET

J.S. 27-10.1

1/14 55



ARE TO BE INSTALLED BY THE CONTRACTOR'S SURVEYOR.

CHANGES OR ALTERATIONS TO THE LOCATION OF ANY MONUMENTS SHOWN IN THIS TABLE, REQUIRE PRIOR APPROVAL FROM THE DISTRICT REAL ESTATE ADMINISTRATOR OF THE OHIO DEPARTMENT OF TRANSPORTATION. IN THE EVENT THAT CHANGES OR ALTERATIONS ARE APPROVED, A REVISED CENTERLINE PLAT WITH THE NEW LOCATIONS SHALL BE RECORDED IN THE APPLICABLE COUNTY RECORDS AND THE OHIO DEPARTMENT OF TRANSPORTATION. SPECIFICATIONS FOR MONUMENT ASSEMBLIES, REFERENCE MONUMENTS AND RIGHT OF WAY MONUMENTS ARE SHOWN ON STANDARD CONSTRUCTION DRAWING RM-1.1.

RECEIVED	, ,20
RECORDED	,20
воок	PAGE
COUNTY	RECORDER


I, MARTIN D. WEBSTER, P.S., HAVE CONDUCTED A SURVEY OF THE EXISTING CONDITIONS FOR THE OHIO DEPARTMENT OF TRANSPORTATION IN JANUARY OF 2020. THE RESULTS OF THAT SURVEY ARE CONTAINED HEREIN. THE HORIZONTAL COORDINATES EXPRESSED HEREIN ARE BASED ON THE OHIO STATE PLANE COORDINATES SYSTEM, SOUTH ZONE, NAD 1983(86) BY GPS OBSERVATION UTILIZING THE OHIO DOT VRS RTK NETWORK. ALL DISTANCES ARE GROUND DISTANCES. PROJECT GRID FACTOR (INCLUDING SCALE AND ELEVATION FACTORS) IS 0.999940952. FURTHER MORE; I HAVE CALCULATED THE PROPOSED PROPERTY LINES, GROSS TAKE, PRESENT ROADWAY OCCUPIED (PRO), NET TAKE AND NET RESIDUE; AS WELL AS PREPARED THE LEGAL DESCRIPTIONS NECESSARY TO ACQUIRE THESE PARCELS AS SHOWN HEREIN. AS A PART OF THIS PROJECT I HAVE DETERMINED THE LOCATIONS OF THE EXISTING PROPERTY LINES FOR PROPERTY TAKES CONTAINED HEREIN. THE CENTERLINE MONUMENTATION CALLED FOR HEREIN WILL BE SET UNDER MY DIRECT SUPERVISION DURING THE CONSTRUCTION OF THIS PROJECT. THIS WORK WILL BE DONE IN ACCORDANCE WITH OAC 4733-37 AS CITED BELOW. ALL OF MY WORK CONTAINED HEREIN WAS CONDUCTED IN ACCORDANCE WITH OHIO ADMINISTRATIVE CODE 4733-37 COMMONLY KNOWN AS MINIMUM STANDARDS FOR BOUNDARY SURVEY IN THE STATE OF OHIO UNLESS SO NOTED. THE WORDS I AND MY AS USED HEREIN ARE TO MEAN THAT EITHER MYSELF OR SOMEONE WORKING FOR ME UNDER MY DIRECT CONTROL OR SUPERVISION.

MARTIN D. WEBSTER, P.S.

OHIO PROFESSIONAL LAND SURVEYOR #7620

- R.R SPIKE FOUND
- △ BENCH MARK FOUND
- + X NOTCH SET

SURVEYORS SEAL:



2/14

00

7

0

2

S

AM

56 (68)