RIC-30-16.42

LOCATION MAP

LATITUDE: 40°46'43" LONGITUDE: 82°25'37"





DESIGN DESIGNATION	U.S.R.	30
CURRENT ADT (2019) DESIGN YEAR ADT (2039) DESIGN HOURLY VOLUME (2039) DIRECTIONAL DISTRIBUTION TRUCKS (24 HOUR B&C) DESIGN SPEED LEGAL SPEED DESIGN FUNCTIONAL CLASSIFICATION: NHS NON -INTERSTATE - FREEWAYS & EXPRESSIONS PROJECT	23,500 2,100 58% 18% 60 MPH 60 MPH	

STATE OF OHIO DEPARTMENT OF TRANSPORTATION

RIC-30-16.42

MIFFLIN TOWNSHIP RICHLAND COUNTY

INDEX OF SHEETS:

TITLE SHEET	1
GENERAL NOTES	2-3
M.O.T. NOTES & DETOUR MAP	4-7
GENERAL SUMMARY	8
STRUCTURE RIC-30-16.42 DETAILS	9-12

UNDERGROUND UTILITIES OHIO811.org

DESIGN EXCEPTIONS

NONE

ENGINEERS SEAL:				STANDAR	CONSTRUCTION DRAWINGS	SPECIFICATIONS	PROVISIONS
MINIMUL.	DM-4.3	1/15/16	TC-41.20	10/18/13		800-2016 4/19/19	
WHITE OF THE	DM-4.4	1/15/16	TC-42.10	10/18/13		821 4/20/12	
The American Hally			TC-52.10	10/18/13		832 10/19/18	
NICHOLAS NICHOLAS R. R. E-81255 E-81255 E-81255 AMALE ROMANIA CONTROL C	GSD-1~96	7/19/02	TC-52.20	7/20/18		849 1/18/13	
I I MICHOLAS			TC-72.20	7/20/18			
FOSTER *	MT-95.30	4/19/19					
FOSTER X	MT-95.50	7/21/17					
E-81255	MT-98.10	1/20/17					
The State of the s	MT-98.11	4/19/19					
The state of the s	MT-98.29	1/20/17					
MINISTONAL EMILIA	MT-101.60	1/20/17					
Mannana Comment	MT-104.10	10/16/15					
SIGNED: Nicholae R Fester	MT-105.10	7/19/13					
SIGNED: INCHORDE IN JUSTICE							
DATE: 6/3/2019	•						
DAIL.							

PROJECT DESCRIPTION

REPAIR STRUCTURE DUE TO ACCIDENT BY HEAT STRAIGHTENING, CROSS FRAME ASSEMBLY REPLACEMENT AND PAINTING.

EARTH DISTURBED AREAS

PROJECT EARTH DISTURBED AREAS (MAINTENANCE PROJECT) ESTIMATED CONTRACTOR EARTH DISTURBED AREA: N/A
(MAINTENANCE PROJECT) NOTICE OF INTENT EARTH DISTURBED AREAL RBED AREA: N/A (MAINTENANCE PROJECT)

LIMITED ACCESS

THIS IMPROVEMENT IS ESPECIALLY DESIGNED FOR THROUGH TRAFFIC AND HAS BEEN DECLARED A LIMITED ACCESS HIGHWAY OR FREEWAY BY ACTION OF THE DIRECTOR IN ACCORDANCE WITH THE PROVISIONS OF SECTION 5511.02 OF THE OHIO REVISED CODE.

2019 SPECIFICATIONS

THE STANDARD SPECIFICATIONS OF THE STATE OF OHIO, DEPARTMENT OF TRANSPORTATION, INCLUDING SUPPLEMENTAL SPECIFICATIONS LISTED IN THE PLANS AND CHANGES LISTED IN THE PROPOSAL SHALL GOVERN THIS IMPROVEMENT.

I HEREBY APPROVE THESE PLANS AND DECLARE THAT THE MAKING OF THIS IMPROVEMENT WILL NOT REQUIRE THE CLOSING TO TRAFFIC OF THE HIGHWAY EXCEPT FOR THE WESTBOUND ON AND OFF RAMPS TO REED ROAD AS DESCRIBED ON SHEET 4 AND THAT PROVISIONS FOR THE MAINTENANCE AND SAFETY OF TRAFFIC WILL BE AS SET FORTH ON THE PLANS AND ESTIMATES.

UNDER AUTHORITY OF SECTION 4511.21, DIVISION (H) OF THE OHIO REVISED CODE, THE REVISED PRIMA FACIE SPEED LIMITS AS INDICATED HEREIN ARE DETERMINED TO BE REASONABLE AND SAFE, AND ARE HEREBY ESTABLISHED FOR THE DURATION OF THIS PROJECT. THE PRIMA FACIE SPEED LIMIT OR LIMITS HEREBY ESTABLISHED SHALL BECOME EFFECTIVE WHEN APPROPRIATE SIGNS GIVING NOTICE THEREOF ARE ERECTED.

DATE OG/OS/LS DISTRICT DEPUTY DIRECTOR

CURRIENTAL

DIRECTOR, DEPARTMENT OF TRANSPORTATION

PLANS PREPARED BY:



12

30

O

-FEDER

NO

11038

NO

ž

UTILITIES

THERE ARE NO UNDERGROUND UTILITIES SHOWN ON THIS PLAN. THE NATURE OF THE WORK BY THIS PROJECT WILL NOT AFFECT ANY KNOWN UNDERGROUND UTILITIES THAT EXIST UNDER OR ADJACENT TO THE WORK AREA.

CONSTRUCTION NOTIFICATION

THE CONTRACTOR SHALL ADVISE THE PROJECT ENGINEER IN A TIME PERIOD CONCURRENT WITH THE REQUIREMENTS OF THE NOTIFICATION OF TRAFFIC RESTRICTIONS NOTE PRIOR TO THE FOLLOWING: THE START OF CONSTRUCTION ACTIVITIES, LANE RESTRICTIONS, LANE CLOSURES, AND OR ROAD CLOSURES. THE PROJECT ENGINEER WILL FORWARD THIS INFORMATION TO THE FOLLOWING:

DISTRICT PUBLIC INFORMATION OFFICE (PIO) BY EMAIL AT DO3.PIO@DOT.OHIO.GOV

DISTRICT PERMIT SECTION BY FAX AT (614) 887-4318 OR EMAIL AT LOUIS.TUMBLIN@DOT.OHIO.GOV

CENTRAL OFFICE SPECIAL HAUL PERMITS SECTION BY FAX AT (614) 728-4099 OR EMAIL AT HAULING.PERMITS@DOT.OHIO.GOV

THE PIO WILL, IN TURN, NOTIFY THE PUBLIC, THE LOCAL EMERGENCY SERVICES, AFFECTED SCHOOLS AND BUSINESSES, AND ANY OTHER IMPACTED LOCAL PUBLIC AGENCY OF ANY OF THE ABOVE MENTIONED ITEMS, VIA MEDIA

EXISTING PLANS

EXISTING PLANS ENTITLED RIC-30-16.37 DATED 1976 MAY BE INSPECTED IN THE ODOT DISTRICT 3 OFFICE IN ASHLAND.

ROUTINE MAINTENANCE

BETWEEN THE TIME THAT BIDS ARE TAKEN AND THE START OF CONSTRUCTION, THE MAINTAINING AGENCY MAY ENTER UPON THE PROJECT AND PERFORM ROUTINE MAINTENANCE SUCH AS CRACK SEALING, PATCHING, AND BERM AND SHOULDER REPAIR. THE EFFECTS, IF ANY, OF THE PERFORMANCE OF ROUTINE MAINTENANCE SHALL BE CONSIDERED AS INHERENT IN WORK OF THE CHARACTER PROVIDED FOR IN THE PLAN AND THE RESULTING CONDITIONS SHALL NOT BE CONSIDERED AS DIFFERING MATERIALLY FROM THOSE EXISTING AT THE TIME BIDS WERE TAKEN.

WORK LIMITS

THE WORK LIMITS SHOWN ON THESE PLANS ARE FOR PHYSICAL CONSTRUCTION ONLY. PROVIDE THE INSTALLATION AND OPERATION OF ALL WORK ZONE TRAFFIC CONTROL AND WORK ZONE TRAFFIC CONTROL DEVICES REQUIRED BY THESE PLANS WHETHER INSIDE OR OUTSIDE THESE WORK LIMITS.

EXISTING STRUCTURE VERIFICATION

DETAILS AND DIMENSIONS SHOWN ON THESE PLANS PERTAINING TO THE EXISTING STRUCTURES HAVE BEEN OBTAINED FROM PLANS OF THE EXISTING STRUCTURES AND FROM FIELD OBSERVATION AND MEASUREMENTS. CONSEQUENTLY, THEY ARE INDICATIVE OF THE EXISTING STRUCTURES AND THE PROPOSED WORK BUT THEY SHALL BE CONSIDERED TENTATIVE AND APPROXIMATE. THE CONTRACTOR IS REFERRED TO CMS SECTIONS 102.05, 105.02 AND 513.04.

BASE CONTRACT BID PRICES UPON A RECOGNITION OF THE UNCERTAINTIES DESCRIBED ABOVE AND UPON A PRE-BID EXAMINATION OF THE EXISTING STRUCTURE. HOWEVER, THE DEPARTMENT WILL PAY FOR ALL PROJECT WORK BASED UPON ACTUAL DETAILS AND DIMENSIONS THAT HAVE BEEN VERIFIED IN

REFERENCES SHALL BE MADE TO STANDARD BRIDGE DRAWINGS 7/19/02

GSD-1-96

DATED

REFERENCES SHALL BE MADE TO SUPPLEMENTAL SPECIFICATION

1/18/13

PAINTING STRUCTURAL STEEL - COLORS

DATED

THE EXISTING BRIDGE WAS PAINTED IN 1994 WITH A THREE COAT (OZEU) PAINT SYSTEM. THE FINISH COAT WAS BLUE MEETING FEDERAL COLOR FS-595A-15450.

DESIGN SPECIFICATIONS

THIS STRUCTURE CONFORMS TO "STANDARD SPECIFICATIONS FOR HIGHWAY BRIDGES" ADOPTED BY THE AMERICAN ASSOCIATION OF STATE HIGHWAY AND TRANSPORTATION OFFICIALS, 2002 INCLUDING THE 2003, 2004, 2005 AND 2006 SPECIFICATIONS AND THE ODOT BRIDGE DESIGN MANUAL.

DESIGN LOADING

HS20-44

DESIGN DATA

STRUCTURAL STEEL - ASTM A709 - GR50 YIELD STRENGTH 50,000 PSI CVN IS NOT REQUIRED FOR CROSS FRAME MATERIALS

STEEL RESTRAINT OR PRELOAD LIMITS

EXISTING ASTM A36. DO NOT SUBJECT ANY PART OF THE STRUCTURE TO A JACKING, PULLING OR RESTRAINING UNIT STRESS EXCEEDING 18,000 PSI (50% OF YIFI D).

ITEM 513 - STRUCTURAL STEEL MEMBERS, LEVEL UF, AS PER PLAN

ALL REQUIREMENTS OF 513 APPLY TO SHOP FABRICATED MEMBERS. PERFORM WORK FOR FIELD FABRICATED MEMBERS ACCORDING TO ITEM 513, EXCEPT AS MODIFIED HEREIN. THE DEPARTMENT WILL NOT REQUIRE THE CONTRACTOR PERFORMING FIELD FABRICATION TO BE PRE-QUALIFIED AS SPECIFIED IN SUPPLEMENT 1078. SUBMIT A WRITTEN LETTER OF MATERIAL ACCEPTANCE. SUPPLEMENT 1078. SUBMIT A WRITTEN LETTER OF MATERIAL ACCEPTANCE, 501.06, TO THE ENGINEER. PROVIDE SHOP DRAWINGS ACCORDING TO 513.06 OR SUPPLY THE ENGINEER WITH "AS-BUILT" DRAWINGS MEETING 513.06 AFTER COMPLETION OF FIELD FABRICATION. THE ENGINEER WILL REVIEW THE SUBMITTED DRAWINGS FOR CONCURRENCE WITH THE FINAL AS-BUILT CONDITION. IF NECESSARY, THE ENGINEER MAY CONTACT THE OFFICE OF STRUCTURAL ENGINEERING FOR TECHNICAL ASSISTANCE. IF THE ENGINEER IS SATISFIED WITH THE "AS-BUILT" DRAWINGS AND THE DELIVERED MATERIALS, SUPPLY A COPY OF THE DRAWINGS, STAMPED AND DATED, TO THE STRUCTURAL, WELDING AND METALS SECTION OF THE OFFICE OF MATERIAL MANAGEMENT FOR RECORD PURPOSES.

COST TO REMOVE EXISTING CROSS FRAME MEMBERS AND ALL NECESSARY GRINDING SHALL BE INCLUDED IN THIS ITEM.

THE FOLLOWING MEMBERS ARE INCLUDED IN THIS ITEM: 3 X 3 X 5/16" ANGLE.

<u> ITEM 514 - FIELD PAINTING OF DAMAGED</u> STRUCTURAL STEEL, AS PER PLAN (THREE COAT)

THIS ITEM CONSISTS OF CLEANING AND FIELD PAINTING STRUCTURAL STEEL AND NEW REPLACEMENT STEEL. THIS WORK CONSIST OF PERFORMING SURFACE PREPARATION AND APPLYING A THREE-COAT PAINT SYSTEM TO THE PREPARED STEEL AND FEATHERED REMOVAL AREAS OF EXISTING PAINT.

C&MS 514.05 THROUGH 514.10 AND 514.13.D APPLY UNLESS MODIFIED BY THESE NOTES.

3.0 WASHING EXISTING OZEU PAINTED SURFACES

CLEAN SURFACES TO BE COATED WITH LOW PRESSURE WATER CLEANING TO REMOVE ALL DIRT, DEBRIS, ANIMAL EXCREMENT, SALT CONTAMINANTS AND OTHER ACCUMULATED FOREIGN MATERIAL, TO INCLUDE HYDRAULIC FLUID IN ACCORDANCE WITH SSPC-SP12 (LP WC), LOW PRESSURE WATER CLEANING. THE PRESSURE WASHER SHALL BE CAPABLE OF ACHIEVING AT LEAST 2000 POUNDS PER SQUARE INCH AT THE NOZZLE. WHEN USING THE POWER WASHING EQUIPMENT, THE NOZZLE SHALL BE MAINTAINED NO MORE THAN 10 INCHES FROM THE SURFACE. SUPPLY AND USE POTABLE WATER. PROVIDE TO THE ENGINEER A LETTER OF WRITTEN ACCIPTANCE FOR ANY BIODEGRADABLE DETERGENTS OR CLEANERS USED IN CONJUNCTION WITH THIS METHOD.

COLLECT AND CONTAIN WATER AND DEBRIS REMOVED DURING WASHING OPERATIONS ABOVE WATER FEATURES IN CONFORMANCE WITH C&MS 514.08 AND C&MS 514.13.D FOR ANY DEBRIS. CREATE SETTLEMENT COLLECTION BASINS AND STRAIN ALL WASH WATER ABOVE LAND FEATURES AS NECESSARY TO PRODUCE VISIBLY CLEAR WATER AND COMPLY WITH C&MS 514.08 AND C&MS 514.13.D FOR ANY DEBRIS.

4.0 SURFACE PREPARATION

AFTER THE PRESSURE WASHED SURFACE HAS DRIED, REMOVE EXISTING PAINT COATING TO CONTRACT LIMITS OR AS DIRECTED BY THE ENGINEER ACCORDING TO: SSPC-SP 10, AS SHOWN ON THE PICTORIAL SURFACE PREPARATION STANDARDS FOR PAINTING STEEL SURFACES SHOWN IN SSPC-VIS 1. THE ENGINEER WILL USE THE SSPC-VIS 1 TO DETERMINE THE ACCEPTANCE OF THE SURFACE PREPARATION. FEATHER THE EXISTING PAINT TO EXPOSE A MINIMUM OF 1/2 INCH OF EACH COAT. CONTAIN AND DISPOSE DISPOSE OF WASTE GENERATED BY THE CLEANING ACCORDING TO C&MS 514.13.D.

ROUND ALL EXPOSED CORNERS OF MAIN MATERIAL TO BE PAINTED AS NECESSARY TO ACHIEVE A 1/16 INCH RADIUS OR EQUIVALENT FLAT SURFACE AT A 45 DEGREE ANGLE.

5.0 FIFI D PAINTING

APPLY THE PRIME, INTERMEDIATE AND FINISH COATS OF THE THREE-COAT PAINT SYSTEM SPECIFIED IN C&MS 708.02, ACCORDING TO C&MS 514.15, 514.16, 514.17, 514.19 AND 514.20 TO CONTRACT LIMITS OR AS DIRECTED BY THE ENGINEER. TINT THE FINISH COAT TO MATCH THE EXISTING BLUE COLOR MEETING FEDERAL COLOR FS-595A-16314 AND TO THE ENGINEERS SATISFACTION. THE ENGINEER WILL DETERMINE THE PRIME AND INTERMEDIATE COAT THICKNESS USING A TYPE 2 MAGNETIC GAGE AT SPOT LOCATIONS. THE PRIME, INTERMEDIATE AND FINISH COAT OF PAINT SHALL MEET THE MINIMUM DRY FILM THICKNESS REQUIREMENTS OF C&MS 514.20. APPLY PAINT AS FOLLOWS:

- A. APPLY THE PRIME COAT ONLY TO THE PREPARED SURFACE OF THE BARE STEEL AND THE EXISTING PRIME COAT EXPOSED BY FEATHERING. DO NOT APPLY THE PRIME COAT TO THE ADJACENT INTERMEDIATE COAT.
- B. APPLY THE INTERMEDIATE COAT TO THE NEW PRIME COAT AND TO THE EXISTING INTERMEDIATE COATS THAT ARE EXPOSED BY FEATHERING.
- C. APPLY THE FINISH COAT TO THE NEW INTERMEDIATE COAT AND TO THE EXISTING FINISH COATS THAT ARE EXPOSED BY FFATHERING.
- AT THE PERIMETER OF THE REPAIR AREA. APPLY THE PRIME. INTERMEDIATE AND FINISH COATS WITH A BRUSH. IN LIEU OF BRUSHING THE CONTRACTOR MAY DOUBLE MASK AREAS NOT TO BE COATED AND SPRAY TO FEATHERED REMOVAL LINES.

BLEND REPAIR AREAS WITH THE ADJACENT COATING TO PROVIDE A FINISHED SURFACE IN THE PATCHED AREAS THAT IS SMOOTH AND HAS AN EVEN PROFILE WITH THE ADJACENT SURFACE.

6.0 MEASUREMENT

THE DEPARTMENT WILL MEASURE FIELD PAINTING OF DAMAGED STRUCTURAL STEEL, AS PER PLAN (THREE COAT) BY THE NUMBER OF SQUARE FEET OF STRUCTURAL STEEL PAINTED.

THE DEPARTMENT WILL DETERMINE THE SURFACE AREA BY TAKING EXACT FIELD MEASUREMENTS OF ALL PAINTED SURFACES AND CALCULATIONS.

2

G

7.0 BASIS OF PAYMENT

THE DEPARTMENT WILL PAY FOR ACCEPTED QUANTITIES
AT THE CONTRACT PRICES AS FOLLOWS:
THE DEPARTMENT MAY CONSIDER PAINT AS ELIGIBLE FOR
PAYMENT FOR MATERIAL ON-HAND AS SPECIFIED IN 109.10,
HOWEVER, ONLY PAINT THAT THE CONTRACTOR CAN PROVE TO THE
ENGINEER WILL BE USED DURING THE CONSTRUCTION SEASON IS
ELIGIBLE FOR PAYMENT. THE CONTRACTOR SHALL PROVIDE THE
ENGINEER CALCULATIONS INDICATING THE TOTAL SQUARE FEET
OF STEEL TO BE PAINTED DURING THE
CONSTRUCTION SEASON. THE CONTRACTOR SHALL ALSO PROVIDE
CALCULATIONS SHOWING THE TOTAL NUMBER OF GALLONS
REQUIRED.

IF THE CONTRACTOR CAUSES DAMAGE OR INJURY TO PUBLIC OR PRIVATE PROPERTY, THE DEPARTMENT WILL NOT PAY FOR RESTORING THE PROPERTY TO ITS ORIGINAL CONDITION.

THE DEPARTMENT WILL NOT PAY FOR REPAIRING ADJACENT COATINGS DAMAGED DURING THE WASHING, POWER TOOL CLEANING OR BLAST CLEANING OPERATION.

THE DEPARTMENT WILL NOT PAY FOR REMOVING AND REPLACING AN AREA OF COATING BECAUSE A SPOT OR MAXIMUM AVERAGE THICKNESS EXCEEDS THE MAXIMUM SPOT THICKNESS.

THE DEPARTMENT WILL NOT PAY FOR ADDITIONAL TESTING REQUIRED BY ANY HAULER, TREATMENT FACILITY, DISPOSAL FACILITY OR LANDFILL.

THE DEPARTMENT WILL NOT PAY FOR ACCESSING, INSPECTING, AND REPAIRING AREAS THAT ARE NOT FOUND TO BE IN CONFORMANCE WITH THE SPECIFICATIONS AND PERTINENT CONTRACT DOCUMENTS.

ALL OTHER REQUIREMENTS OF THIS FIELD PAINTING SPECIFICATION ARE CONSIDERED INCIDENTAL TO THE WORK.

ITEM UNIT

DESCRIPTION

514 SQUARE FEET

FIELD PAINTING OF DAMAGED STRUCTURAL STEEL, AS PER PLAN (THREE COAT)

ITEM 849 - SURFACE PREPARATION ITEM 849 - REPAIRING DAMAGED MEMBERS BY GRINDING ITEM 849 - STRAIGHTENING DAMAGED MEMBERS ITEM 849 - DAMAGE ASSESSMENT

THESE ITEMS SHALL BE IN ACCORDANCE WITH THE SUPPLEMENTAL SPECIFICATION FOR HEAT STRAIGHTENING OF DAMAGED STRUCTURAL STEEL.

PAYMENT FOR ALL OF THE ABOVE SHALL BE AT THE UNIT PRICE BID FOR EACH OF THE ABOVE ITEMS, WHICH SHALL INCLUDE ALL LABOR, EQUIPMENT, MATERIALS AND INCIDENTALS NECESSARY TO COMPLETE THE ABOVE WORK.

 \bigcirc

DETOUR I IMITATION:

 \bigcirc

ALL LANES OF TRAFFIC ON U.S. 30 SHALL BE MAINTAINED AT ALL TIMES EXCEPT THAT THROUGH TRAFFIC IN THE WEST BOUND LANES ON U.S. 30 SHALL HAVE LANE CLOSURES AS PER SHEETS 6 AND 7 AND AS PER STANDARD CONSTRUCTION DRAWINGS MT-95.30 AND MT-98.29. THE WEST BOUND EXIT AND ENTRANCE RAMPS FROM REED ROAD MAY BE CLOSED FOR UP TO 30 CONSECUTIVE DAYS DURING PHASE II OF THE MAINTENANCE OF TRAFFIC. SEE SHEETS 6 AND 7 FOR DETAILS.

THE CONTRACTOR SHALL ALSO NOTIFY, IN WRITING, THE FOLLOWING AGENCIES AT LEAST TEN (10) DAYS PRIOR TO THE TIME WHEN THE US 30 RAMP DETOUR WILL BE IMPLEMENTED:

RICHLAND COUNTY ENGINEER TOWNSHIP TRUSTEES (TWP. ROADS ONLY) LOCAL POLICE, FIRE, AND AMBULANCE DEPARTMENT(S) LOCAL SCHOOL DISTRICT(S) RICHLAND COUNTY SHERIFF

THE CONTRACTOR SHALL BE RESPONSIBLE FOR FURNISHING, INSTALLING, MAINTAINING AND REMOVING THE GATES AND BARRICADES AT THE APPROXIMATE WORK LIMITS OF THE PROJECT, AND THE ADVANCE WARNING SIGNS AS SHOWN ON STANDARD CONSTRUCTION DRAWING MT-101.60.

INTERIM COMPLETION DATE:

THE THIRTY (30) CONSECUTIVE CALENDAR DAYS SHALL BE CONSIDERED AN INTERIM COMPLETION DATE, AND FOR EACH CALENDAR DAY BEYOND THE THIRTY (30) CONSECUTIVE CALENDAR DAYS THAT THE ROADWAY REMAINS CLOSED TO TRAFFIC, THE CONTRACTOR SHALL BE ASSESSED A DISINCENTIVE IN THE AMOUNT OF \$1000 PER DAY.

ACCESS TO ADJACENT PROPERTIES SHALL BE MAINTAINED AT ALL TIMES, AS PER SECTION 614.02 (A).

ALL WORK AND TRAFFIC CONTROL DEVICES SHALL BE IN ACCORDANCE WITH 614 AND OTHER APPLICABLE PORTIONS OF THE SPECIFICATION, AS WELL AS THE OHIO MANUAL OF UNIFORM TRAFFIC CONTROL DEVICES. PAYMENT FOR ALL LABOR, EQUIPMENT AND MATERIALS SHALL BE INCLUDED IN THE LUMP SUM CONTRACT PRICE FOR ITEM 614, MAINTAINING TRAFFIC, UNLESS SEPARATELY ITEMIZED IN THE PLAN.

PROJECT DETOUR LIMITATIONS

THE ROADWAY SHALL NOT BE CLOSED TO TRAFFIC FOR THE REPAIR OF THE EXISTING STRUCTURE UNTIL ALL MATERIAL AND EQUIPMENT NECESSARY TO PLACE THE ROADWAY BACK INTO SERVICE HAVE BEEN TESTED, APPROVED AND ARE READY FOR DELIVERY TO AND/OR USE ON THE PROJECT SITE.

SHOULD THE CONTRACTOR FAIL TO MEET ANY OF THESE REQUIREMENTS. THE CONTRACTOR SHALL BE ASSESSED LIQUIDATED DAMAGES IN ACCORDANCE WITH CMS 108.07.

DETOUR SIGNING

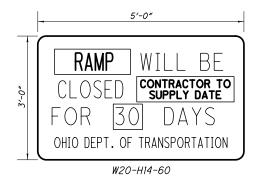
THE FOLLOWING QUANTITY IS INCLUDED FOR THE CONTRACTOR TO PROVIDE THE DETOUR SIGNING AS SHOWN AS PER 614.06 (B):

ITEM 614, DETOUR SIGNING - LUMP

THE CONTRACTOR SHALL NOTIFY THE ODOT DISTRICT THREE ROADWAY SERVICES MANAGER, IN WRITING, A MINIMUM OF FOURTEEN (14) DAYS IN ADVANCE OF THE DATE THE DETOUR IS NEEDED. THE CONTRACTOR WILL INSTALL, MAINTAIN AND SUBSEQUENTLY REMOVE THE DETOUR SIGNING.

NOTICE OF CLOSURE SIGNS

THESE SIGNS SHALL BE ERECTED BY THE CONTRACTOR AT LEAST ONE WEEK IN ADVANCE OF THE SCHEDULED RAMP CLOSURES. THE SIGNS SHALL BE ERECTED ON THE RIGHT-HAND SIDE OF THE ROAD FACING TRAFFIC. THEY SHALL BE PLACED SO AS NOT TO INTERFERE WITH THE VISIBILITY OF ANY OTHER TRAFFIC CONTROL SIGNS. THEY SHOULD BE ERECTED AT THE POINT OF CLOSURE. PAYMENT FOR THIS WORK SHALL BE INCLUDED IN THE LUMP SUM BID FOR ITEM 614, MAINTAINING TRAFFIC, AND IT SHALL INCLUDE FURNISHING, ERECTING, MAINTAINING AND REMOVING THE SIGNS AND SUPPORTS.



MAINTENANCE OF LOCAL DETOUR ROUTE

A LOCAL DETOUR ROUTE, OTHER THAN THE OFFICIAL SIGNED ODOT DETOUR ROUTE, MAY BE SELECTED BY AGREEMENT BETWEEN ODOT AND LOCAL GOVERNMENTAL AGENCIES PRIOR TO THE HIGHWAY CLOSURE.

DURING THE TIME THAT TRAFFIC IS DETOURED, THE CONTRACTOR SHALL MAINTAIN THIS ROUTE IN A CONDITION WHICH IS REASONABLY SMOOTH AND FREE FROM HOLES, RUTS, RIDGES, BUMPS, DUST AND STANDING WATER. ONCE THE DETOUR IS REMOVED AND TRAFFIC RETURNED TO ITS NORMAL PATTERN. THE DESIGNATED LOCAL DETOUR ROUTE SHALL BE RESTORED TO A CONDITION THAT IS EQUIVALENT TO THAT WHICH EXISTED PRIOR TO ITS USE FOR THIS PURPOSE. ALL SUCH WORK SHALL BE PERFORMED WHEN AND AS DIRECTED BY THE ENGINEER. THE DESIGNATED LOCAL DETOUR ROUTE IS TO BE REVIEWED AND REPAIRED PRIOR TO THE ASPHALT CONTRACTOR OR SUBCONTRACTOR LEAVING THE PROJECT.

PAYMENT FOR THE WORK NECESSARY TO REPAIR THESE LOCAL ROADS WILL BE PERFORMED BY CHANGE ORDER.

ITEM 614 - LAW ENFORCEMENT OFFICER WITH PATROL CAR FOR ASSISTANCE DURING CONSTRUCTION OPERATIONS

IN ADDITION TO THE REQUIREMENTS OF CMS 614 AND THE LATEST EDITION OF THE OHIO MANUAL OF UNIFORM TRAFFIC CONTROL DEVICES (OMUTCD), A UNIFORMED LAW ENFORCEMENT OFFICER (AND OFFICIAL PATROL CAR WITH MOUNTED EMERGENCY FLASHING LIGHTS) SHALL BE PROVIDED FOR CONTROLLING TRAFFIC FOR THE FOLLOWING TASKS AS DIRECTED BY THE ENGINEER:

FOR LANE CLOSURES: DURING INITIAL SET-UP PERIODS, TEAR DOWN PERIODS, SUBSTANTIAL SHIFTS OF A CLOSURE POINT OR WHEN NEW LANE CLOSURE ARRANGEMENTS ARE INITIATED.

DURING THE ENTIRE ADVANCE PREPARATION AND CLOSURE SEQUENCE WHERE COMPLETE BLOCKAGE OF TRAFFIC IS REQUIRED.

LAW ENFORCEMENT OFFICERS (LEO'S) SHOULD NOT BE USED WHERE THE OMUTCD INTENDS THAT FLAGGERS BE USED. LEO'S ARE CONSIDERED TO BE EMPLOYED BY THE CONTRACTOR AND THE CONTRACTOR SHALL BE RESPONSIBLE FOR THEIR ACTIONS. ALTHOUGH THEY ARE EMPLOYED BY THE CONTRACTOR, THE PROJECT ENGINEER SHALL HAVE CONTROL OVER THEIR PLACEMENT. THE OFFICIAL PATROL CAR SHALL BE A PUBLIC SAFETY VEHICLE AS REQUIRED BY THE OHIO REVISED CODE. THE CONTRACTOR SHALL PROVIDE THE LEO WITH A TWO WAY COMMUNICATION DEVICE WHICH SHALL BE RETURNED TO THE CONTRACTOR AT THE END OF HIS/HER SHIFT.

LEO'S SHOULD NOT FORGO THEIR TRAFFIC CONTROL RESPONSIBILITIES TO APPREHEND MOTORISTS FOR ROUTINE TRAFFIC VIOLATIONS. HOWEVER, IF A MOTORIST'S ACTIONS ARE CONSIDERED TO BE RECKLESS, THEN PURSUIT OF THE MOTORIST IS

THE CONTRACTOR SHALL MAKE ARRANGEMENTS FOR THESE SERVICES AND PROVIDE 72 HOURS ADVANCE NOTICE AS REQUIRED BY THE HIGHWAY PATROL LISTED BELOW:

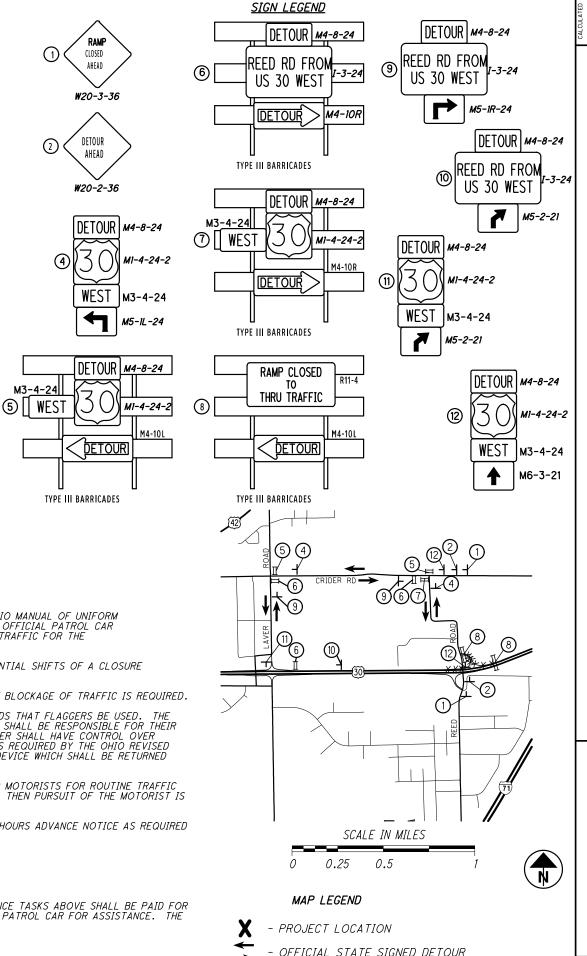
STATE HIGHWAY PATROL, RICHLAND COUNTY 2221 SOUTH MAIN STREET MANSFIELD, OH 44907

LAW ENFORCEMENT OFFICERS WITH PATROL CAR REQUIRED BY THE TRAFFIC MAINTENANCE TASKS ABOVE SHALL BE PAID FOR ON A UNIT PRICE (HOURLY) BASIS UNDER ITEM 614 - LAW ENFORCEMENT OFFICER WITH PATROL CAR FOR ASSISTANCE. THE FOLLOWING ESTIMATED QUANTITY HAS BEEN CARRIED TO THE GENERAL SUMMARY:

ITEM 614 - LAW ENFORCEMENT OFFICER WITH PATROL CAR FOR ASSISTANCE 40 HOURS

THE HOURS PAID SHALL INCLUDE MINIMUM SHOW-UP TIME REQUIRED BY THE LAW ENFORCEMENT AGENCY INVOLVED.

IF THE CONTRACTOR WISHES TO UTILIZE LEO'S FOR FLAGGING AND TRAFFIC CONTROL OTHER THAN FOR THAT REQUIRED IN THESE PLANS, THEY MAY DO SO AT THEIR OWN EXPENSE.



 \bigcirc

- GATES AND BARRICADES, AS PER MT-101.60

4

9

 $\overline{}$

0

3

S 2

ш

⋖

 $\mathbf{\alpha}$

S

Z

Z W

AIN

Σ

 Ξ

 \bigcirc

ITEM 614 - PORTABLE CHANGEABLE MESSAGE SIGN. AS PER PLAN

THE CONTRACTOR SHALL FURNISH, INSTALL, MAINTAIN, AND REMOVE WHEN NO LONGER NEEDED, A CHANGEABLE MESSAGE SIGN(S) ON SITE FOR THE DURATION OF THE PROJECT. THE SIGN(S) SHALL BE OF A TYPE SHOWN ON A LIST OF APPROVED PCMS UNITS MAINTAINED BY THE DIRECTOR (OFFICE OF MATERIALS MANAGEMENT). THE APPROVED LIST OF PORTABLE CHANGEABLE MESSAGE SIGNS CAN BE FOUND ON THE ODOT WEB SITE BY CLICKING ON THE SERVICES MENU, THEN CLICKING ON MATERIALS MANAGEMENT. THE LIST CONTAINS CLASS A AND B UNITS WITH MINIMUM LEGIBILITY DISTANCES OF 650 FT AND 475 FT RESPECTIVELY.

EACH SIGN SHALL BE TRAILER-MOUNTED AND EQUIPPED WITH A FUNCTIONAL DIMMING MECHANISM TO DIM THE SIGN DURING DARKNESS AND A TAMPER AND VANDAL PROOF ENCLOSURE. EACH SIGN SHALL BE PROVIDED WITH APPROPRIATE TRAINING AND OPERATION INSTRUCTIONS TO ENABLE ON SITE PERSONNEL TO OPERATE AND TROUBLESHOOT THE UNIT. THE SIGN(S) SHALL ALSO BE CAPABLE OF BEING POWERED BY AN ELECTRICAL SERVICE DROP FROM A LOCAL UTILITY COMPANY. PCMS TRAILERS SHALL BE DELINEATED ON A PERMANENT BASIS BY AFFIXING CONSPICUITY TAPE CONFORMING TO CMS 614.03 IN A CONTINUOUS LINE ON THE FACE OF THE TRAILER AS SEEN BY ONCOMING ROAD USERS.

THE PROBABLE PCMS LOCATIONS WILL BE DETERMINED BY THE ENGINEER PRIOR TO BEGINNING WORK ON THIS PROJECT. PLACEMENT, OPERATIONS, MAINTENANCE, AND ALL ACTIVATION OF THE SIGNS BY THE CONTRACTOR SHALL BE AD DIRECTED BY THE ENGINEER. THE PCMS SHALL BE LOCATED IN A HIGHLY VISIBLE POSITION, YET PROTECTED FROM TRAFFIC. THE CONTRACTOR SHALL, AT THE DIRECTION OF THE ENGINEER, RELOCATE THE PCMS TO IMPROVE VISIBILITY OR ACCOMMODATE CHANGED CONDITIONS. WHEN NOT IN USE, THE PCMS SHALL BE TURNED OFF. ADDITIONALLY. WHEN NOT IN USE FOR EXTENDED PERIODS OF TIME. THE PCMS SHALL BE TURNED TO FACE AWAY FROM TRAFFIC AND SHALL DISPLAY A MINIMUM OF ONE YELLOW RETROREFLECTIVE SHEETING SURFACE, A MINIMUM OF 9 INCHES BY 15 INCHES IN SIZE, FACING TRAFFIC.

THE ENGINEER SHALL BE PROVIDED ACCESS TO EACH SIGN UNIT AND SHALL BE PROVIDED WITH APPROPRIATE TRAINING AND OPERATION INSTRUCTIONS TO ENABLE ODOT PERSONNEL TO OPERATE AND TROUBLESHOOT THE UNIT AND TO REVISE SIGN MESSAGES IF NECESSARY.

THE CONTRACTOR SHALL IMPLEMENT A SYSTEM WHEREBY CHANGEABLE MESSAGES WILL BE IMPLEMENTED WITHIN 6 HOURS FOLLOWING TELEPHONE NOTIFICATION FROM THE PROJECT ENGINEER TO A DESIGNATED PHONE.

ALL MESSAGES TO BE DISPLAYED ON THE SIGN WILL BE PROVIDED BY THE ENGINEER. A LIST OF ALL REQUIRED PREPROGRAMMED MESSAGES WILL BE GIVEN TO THE CONTRACTOR AT THE PROJECT PRECONSTRUCTION CONFERENCE. THE SIGN SHALL HAVE THE CAPABILITY TO STORE UP TO 99 MESSAGES. MESSAGE MEMORY OR PREPROGRAMMED DISPLAYS SHALL NOT BE LOST AS A RESULT OF POWER FAILURES TO THE ON BOARD COMPUTER. THE SIGN LEGEND SHALL BE CAPABLE OF BEING CHANGED IN THE FIELD. THREE LINE PRESENTATION FORMATS WITH UP TO SIX MESSAGE PHASES SHALL BE SUPPORTED. PCMS FORMAT SHALL PERMIT THE COMPLETE MESSAGE FOR EACH PHASE TO BE READ AT LEAST TWICE.

THE PCMS SHALL CONTAIN AN ACCURATE CLOCK AND PROGRAMMING LOGIC WHICH WILL ALLOW THE SIGN TO BE ACTIVATED, DEACTIVATED, OR MESSAGES CHANGED UTOMATICALLY AT DIFFERENT TIMES OF THE DAY FOR DIFFERENT DAYS OF THE

THE PCMS SHALL CONTAIN A CELLULAR TELEPHONE DATA LINK WHICH WILL, IN ACTIVE CELLULAR PHONE AREAS, ALLOW REMOTE SIGN ACTIVATION, MESSAGE CHANGES, MESSAGE ADDITIONS, AND REVISION TO TIME OF DAY PROGRAMS. THE SYSTEM SHALL ALSO PERMIT VERIFICATION OF CURRENT AND PROGRAMMED MESSAGES. ONE REMOTE DATA LINK INPUT DEVICE (LAPTOP COMPUTER PLUS MODEM OR EQUIVALENT) SHALL BE FURNISHED FOR USE BY THE DISTRICT TRAFFIC ENGINEER OR EQUIVALENT, AND SHALL BE INSURED AGAINST THEFT.

ITEM 614 - PORTABLE CHANGEABLE MESSAGE SIGN. AS PER PLAN

THE PCMS UNIT SHALL BE MAINTAINED IN GOOD WORKING ORDER BY THE CONTRACTOR IN ACCORDANCE WITH THE PROVISIONS OF CMS 614.07. THE CONTRACTOR SHALL, PRIOR TO ACTIVATING THE UNIT, MAKE ARRANGEMENTS WITH AN AUTHORIZED SERVICE AGENT FOR THE PCMS TO ASSURE PROMPT SERVICE IN THE EVENT OF FAILURE. ANY FAILURE SHALL NOT RESULT IN THE SIGN BEING OUT OF SERVICE FOR MORE THAN 12 HOURS INCLUDING WEEKENDS. FAILURE TO COMPLY MAY RESULT IN AN ORDER TO STOP WORK AND OPEN ALL TRAFFIC LANES AND/OR IN THE DEPARTMENT TAKING APPROPRIATE ACTION TO SAFELY CONTROL TRAFFIC. THE ENTIRE COST TO CONTROL TRAFFIC ACCRUED BY THE DEPARTMENT DUE TO THE CONTRACTOR'S NONCOMPLIANCE WILL BE DEDUCTED FROM MONEYS DUE OR TO BECOME DUE THE CONTRACTOR ON HIS CONTRACT.

THE CONTRACTOR SHALL BE RESPONSIBLE FOR 24 HOUR PER DAY OPERATION AND MAINTENANCE OF THESE SIGNS ON THE PROJECT FOR THE DURATION OF THE PHASES WHEN THE PLAN REQUIRES THEIR USE.

PAYMENT FOR THE ABOVE DESCRIBED ITEM SHALL BE AT THE CONTRACT UNIT PRICE. PAYMENT SHALL INCLUDE ALL LABOR, MATERIALS, EQUIPMENT, FUELS, LUBRICATING OILS, SOFTWARE, HARDWARE, AND INCIDENTALS TO PERFORM THE ABOVE DESCRIBED WORK. THE CONTRACTOR SHALL ONLY BE PAID FOR PCMS UNITS WHEN THEY ARE IN OPERATION ON THE PROJECT AS SPECIFIED IN THE PLANS OR BY THE ENGINEER.

ITEM 614 - PORTABLE CHANGEABLE MESSAGE SIGN, AS PER PLAN 2 SIGN-MONTH

WORK ZONE SPEED ZONES (WZSZs)

THE FOLLOWING WORK ZONE SPEED ZONE (WZSZ) SPEED LIMIT REVISION(S) HAVE BEEN APPROVED FOR USE ON THIS PROJECT WHEN WORK ZONE CONDITIONS AND FACTORS ARE MET AS DESCRIBED BELOW:

WZSZ REVISION NUMBER COUNTY & ROUTE DIRECTION WZ-20577 RIC-30 WB

POTENTIAL WZSZ LOCATIONS SHALL HAVE AN ORIGINAL (PRE-CONSTRUCTION) POSTED SPEED LIMIT OF GREATER THAN 55 MPH, A QUALIFYING WORK ZONE CONDITION OF AT LEAST 0.5 MILE IN LENGTH, AN EXPECTED WORK DURATION OF AT LEAST THREE HOURS, AND A WORK ZONE CONDITION IN PLACE THAT REDUCES THE EXISTING FUNCTIONALITY OF THE TRAVEL LANES OR SHOULDERS (I.E., LANE CLOSURE, LANE SHIFT, CROSSOVER, CONTRAFLOW AND/OR SHOULDER CLOSURE). THE LENGTH OF THE WORK ZONE CONDITION IS MEASURED FROM THE BEGINNING OF THE TAPER FOR THE SUBJECT WORK ZONE CONDITION IMPACTING THE TRAVEL LANES AND/OR SHOULDER TO THE END OF THE DOWNSTREAM TAPER, WHERE DRIVERS ARE RETURNED TO TYPICAL ALIGNMENT. AN EXPECTED WORK DURATION OF AT LEAST THREE HOURS IS REQUIRED TO BALANCE THE ADDITIONAL EXPOSURE CREATED BY INSTALLING AND REMOVING WZSZ SIGNING WITH THE TIME NEEDED TO COMPLETE THE WORK.

IF THE WORK ZONE MEETS THESE MINIMUM CRITERIA, IT SHALL BE ANALYZED FURTHER USING TABLE I BELOW TO DETERMINE IF AND WHEN IT QUALIFIES FOR A SPEED LIMIT REDUCTION. DEPENDING ON THE ORIGINAL POSTED SPEED LIMIT. THE TYPE OF TEMPORARY TRAFFIC CONTROL USED, AND WHETHER OR NOT WORKERS ARE PRESENT, A WARRANTED WZSZ WILL VARY IN THE APPROVED SPEED LIMIT TO BE POSTED OVER TIME.

C&MS ITEM 614, PARAGRAPH 614.02(B), INDICATES THAT TWO DIRECTIONS OF A DIVIDIED HIGHWAY ARE CONSIDERED SEPARATE HIGHWAY SECTIONS. THEREFORE, IF THE WORK ON A MULTI-LANE DIVIDED HIGHWAY IS LIMITED TO ONLY ONE DIRECTION, A SPEED LIMIT REDUCTION IN THE DIRECTION OF THE WORK DOES NOT AUTOMATICALLY CONSTITUTE A SPEED LIMIT REDUCTION IN THE OPPOSITE DIRECTION. EACH DIRECTION SHALL BE ANALYZED INDEPENDENTLY FROM EACH OTHER.

ALL WZSZS FLUCTUATE BETWEEN TWO APPROVED REDUCED SPEED LIMITS OR BETWEEN AN APPROVED REDUCED SPEED LIMIT AND THE ORIGINAL POSTED SPEED LIMIT. ONLY ONE OF TWO SIGNING STRATEGIES SHALL BE USED TO IMPLEMENT A WZSZ. THE PRIMARY SIGNING STRATEGY USES DIGITAL SPEED LIMIT (DSL) SIGN ASSEMBLIES. THE SECONDARY STRATEGY USES TEMPORARY FLATSHEET SPEED LIMIT SIGNS (R2-1)FOR WHEN THERE ARE NO DSL SIGN ASSEMBLIES ON THE APPROVED LIST, OR DSL SIGN ASSEMBLIES ARE NOT AVAILABLE.

WORK ZONE SPEED ZONES (WZSZs) CONTINUED

WZSZS USING DSL SIGN ASSEMBLIES SHALL BE IN ACCORDANCE WITH THIS NOTE, SUPPLEMENTAL SPECIFICATION (SS) 808, AND TRAFFIC SCD MT-104.10. WZSZS USING TEMPORARY FLATSHEET SPEED LIMIT SIGNS SHALL BE IN ACCORDANCE WITH THIS NOTE AND SCD MT-104.10. ADDITIONALLY PAYMENT MAY BE REMOVED, OR A DISINCENTIVE APPLIED. FOR WZSZS USING TEMPORARY FLATSHEET SPEED LIMIT SIGNS THE SAME AS DESCRIBED IN THE MOST RECENT PUBLICATION OF SS 808 IN REGARDS TO WZSZS USING DSL SIGN ASSEMBLIES (SEE SS 808.06 PARAGRAPHS 4 THROUGH 7. INCLUDING TABLE 1).

ONLY ONE WARRANTED SPEED LIMIT APPLIES AT ANY ONE TIME; SPEED LIMIT REDUCTIONS ARE NOT CUMULATIVE. WZSZS SHALL NOT BE USED FOR MOVING/MOBILE ACTIVITIES, AS DEFINED IN OMUTCD PART 6.

WHEN LOOKING UP THE WARRANTED WORK ZONE SPEED LIMITS, ALWAYS USE THE ORIGINAL, PRECONSTRUCTION, POSTED SPEED LIMIT. DO NOT USE A PRIOR OR CURRENT WORK ZONE SPEED LIMIT AS A LOOK UP VALUE IN THE TABLE. POSITIVE PROTECTION IS GENERALLY REGARDED AS PORTABLE BARRIER OR OTHER RIGID BARRIER IN USE ALONG THE WORK AREA WITHIN THE SUBJECT WARRANTED WORK ZONE CONDITION. WITHOUT POSITIVE PROTECTION IS GENERALLY REGARDED AS USING DRUMS, CONES, SHADOW VEHICLE, ETC., ALONG THE WORK AREA WITHIN THE SUBJECT WARRANTED WORK ZONE CONDITION. WORKERS ARE CONSIDERED AS BEING PRESENT WHEN ON-SITE, WORKING WITHIN THE SUBJECT WARRANTED WORK ZONE CONDITION. WHEN THE WORK ZONE CONDITION REDUCING THE EXISTING FUNCTIONALITY OF THE TRAVEL LANES OR SHOULDERS IS REMOVED, THE SPEED LIMIT DISPLAYED SHALL RETURN TO THE ORIGINAL POSTED SPEED LIMIT.

TABLE 1: WARRANTED WORK ZONE SPEED LIMITS (MPH) FOR WORK ZONES ON HIGH-SPEED (GREATER THAN 55 MPH)MULTI-LANE HIGHWAYS

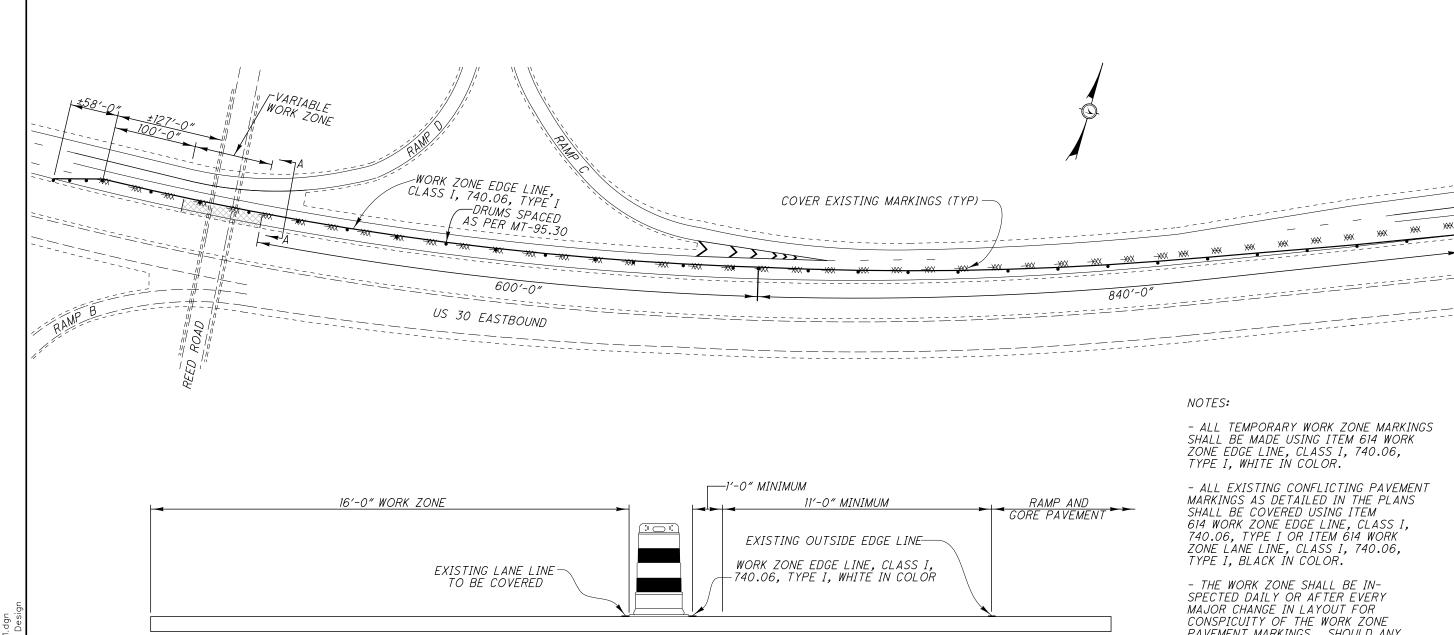
	WITH POSITIVE	PROTECTION	WITHOUT POSI	TIVE PROTECTION
ORIGINAL POSTED	WORKERS	WORKERS NOT	WORKERS	WORKERS NOT
SPEED LIMIT	PRESENT	PRESENT	PRESENT	PRESENT
70	60	65	<i>55</i>	<i>65</i>
<i>65</i>	<i>55</i>	60	50	60
60	55	60	50	60
55	50	55	<i>45</i>	<i>55</i>

PAYMENT FOR THE ABOVE DESCRIBED ITEM SHALL BE AT THE LUMP SUM UNIT COST OF ITEM 614 - MAINTAINING TRAFFIC . PAYMENT SHALL INCLUDE ALL LABOR. MATERIALS, EQUIPMENT, FUELS, LUBRICATING OILS, SOFTWARE, HARDWARE, AND INCIDENTALS TO PERFORM THE ABOVE DESCRIBED WORK. IF IMPLEMENTING WZSZS USING TEMPORARY FLATSHEET SPEED LIMIT SIGNS, THE CONTRACTOR SHALL PROVIDE ENOUGH SIGNS TO PLACE SIGNS ON BOTH THE LEFT AND RIGHT SIDE OF THE ROADWAY AND GET THE TRAFFIC BACK TO NORMAL SPEED AT THE END OF THE WORK ZONE.



S ⋖ PH AIL Ш Ω SUR





TYPICAL SECTION A-A

QUANTITIES FOR PHASE ONE**

ITEM	QUANTITY	UNIT	DESCRIPTION
614	0.32	MILE	WORK ZONE LANE LINE, CLASS I, 740.06, TYPE I (BLACK)
614	0.31	MILE	WORK ZONE EDGE LINE, CLASS I, 740.06, TYPE I (WHITE)
614	5	EACH	REPLACEMENT DRUM

** QUANTITES FOR ONE IMPLEMENTATION ONLY. QUANTITES SHOULD BE MULTIPLIED FOR MULTIPLE IMPLEMENTATIONS.

ALL QUANTITES CARRIED TO THE GENERAL SUMMARY

 \bigcirc

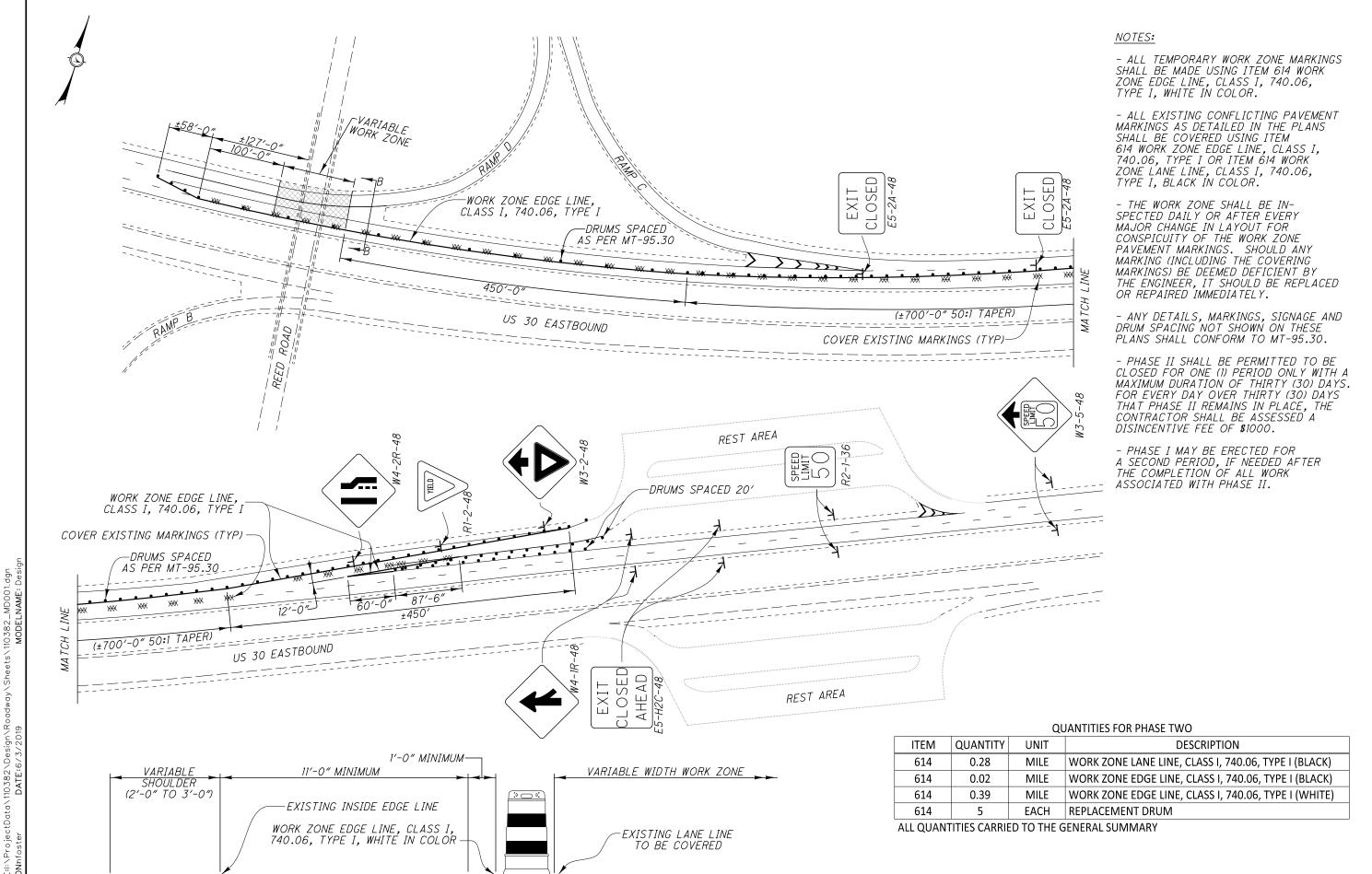
 \bigcirc

- CONSPICUITY OF THE WORK ZONE PAVEMENT MARKINGS. SHOULD ANY MARKING (INCLUDING THE COVERING MARKINGS) BE DEEMED DEFICIENT BY THE ENGINEER, IT SHOULD BE REPLACED OR REPAIRED IMMEDIATELY.
- ANY DETAILS, MARKINGS, SIGNAGE AND DRUM SPACING NOT SHOWN ON THESE PLANS SHALL CONFORM TO MT-95.30.
- PHASE II SHALL BE PERMITTED TO BE CLOSED FOR ONE (1) PERIOD ONLY WITH A MAXIMUM DURATION OF THIRTY (30) DAYS. FOR EVERY DAY OVER THIRTY (30) DAYS THAT PHASE II REMAINS IN PLACE, THE CONTRACTOR SHALL BE ASSESSED A DISINCENTIVE FEE OF \$1000.
- PHASE I MAY BE ERECTED FOR A SECOND PERIOD, IF NEEDED, AFTER THE COMPLETION OF ALL WORK ASSOCIATED WITH PHASE II.









TYPICAL SECTION B-B

 \bigcirc

				S	HEET NUM.		 		PART.	_	ITEM	ITEM	GRAND	UNIT	DESCRIPTION	SEE SHEET	ALCULATED
4	5	6	7	9				01/NHS/	BR		11214	EXT	TOTAL	ONT	DESCRIPTION	NO.	CALC
															EROSION CONTROL		7
								500			832	30000	500	EACH	EROSION CONTROL		1
															STRUCTURE REPAIR (RIC-30-1642)		
				89				89			512	10600	89		CONCRETE REPAIR BY EPOXY INJECTION		
				478				478			513	10201	478	LB	STRUCTURAL STEEL MEMBERS, LEVEL UF, AS PER PLAN	2	
				448				448			514	20001	448	SF	FIELD PAINTING OF DAMAGED STRUCTURAL STEEL, AS PER PLAN (THREE COAT)	2	
				LS				LS			849	10000	LS		DAMAGE ASSESSMENT		
				LS				LS			849	10500	LS		SURFACE PREPARATION		
																	7
				4				4			849	10600	4	HOUR	REPAIRING DAMAGED MEMBERS BY GRINDING		
				LS				LS			849	10700	LS		STRAIGHTENING DAMAGED MEMBERS		П
																	7
															MAINTENANCE OF TRAFFIC		
40								40			614	11110	40	HOUR	LAW ENFORCEMENT OFFICER WITH PATROL CAR FOR ASSISTANCE		
LS								LS			614	12420	LS		DETOUR SIGNING		
		5	5					10			614	12600	10		REPLACEMENT DRUM		1
	2		<u> </u>					2			614	18601	2		PORTABLE CHANGEABLE MESSAGE SIGN, AS PER PLAN	5	
		0.32	0.28					0.6			614	20210	0.6		WORK ZONE LANE LINE, CLASS I, 6", 740.06, TYPE I (BLACK)		\exists
		0.02	0,20					0.0				202.10	010				\exists
			0.02					0.02			614	22210	0.02	MILE	WORK ZONE EDGE LINE, CLASS I, 6", 740.06, TYPE I (BLACK)		
		0.31	0.39					0.7			614	22210	0.7		WORK ZONE EDGE LINE, CLASS I, 6", 740.06, TYPE I (WHITE)		\neg
																	\neg
															INCIDENTALS		\neg
								LS			614	11000	LS		MAINTAINING TRAFFIC		\neg
								2			619	16000	2		FIELD OFFICE, TYPE A		
								LS			624	10000	LS		MOBILIZATION		\neg
												10000					\dashv
					1												_
																	-
																	\dashv
																	\dashv
																	\dashv
																-	\dashv
																-	-
																	\dashv
																	-
																	-
																	-
																	-1
					1		+										-
					 		+										\dashv
																	-
																	-
																	-
																	-
																	-
			-	1	+		 +			-							\dashv
			-	-	+ +		 +			-							\dashv
				1	+ +		 +										\dashv
					 		+										\perp
			-	1			+			+		 				$\overline{}$	$-\Gamma$
							+					 				-	\dashv
																	_
																	_
																	_
																	_
																	╗
							 				1					-	\neg
						l		l								l	Ι.
							+ +										\dashv

